INTEGRATED MANAGEMENT PROJECT OF THE PUTUMAYO-IÇÁ RIVER BASIN

STAKEHOLDER ENGAGEMENT PLAN

EXECUTING AGENCY Wildlife Conservation Society – WCS

> IMPLEMENTING AGENCY World Bank

> > March 2022

Bogota - Colombia

Table of Contents

	Abbreviations and Acronyms	3
1.	Introduction	7
	1.1. Stakeholder Engagement Plan Objectives	7
	1.2. Project description	7
2.	Legal and judicial framework of the stakeholder relationship	. 10
	2.1. International instruments signed by the countries	. 10
	2.2. Legal framework by country	. 10
	2.2.1 Participation and access to information	. 10
	2.2.2 Consultation with Indigenous Peoples	. 12
	2.3. World Bank Policies	. 14
	2.4. WCS Policies on Participation and Consultation	. 15
	2.5 GEF Policies	. 15
3.	Stakeholder identification and analysis	. 15
	3.1 Affected parties	. 16
	3.2 Vulnerable and disadvantaged groups	. 18
	3.3 Other stakeholders	. 20
	3.3.1 Private sector	. 21
4.	Stakeholder engagement strategy	. 22
	Stakeholder engagement strategy 4.1 Phase 1: Information for the general public	
		. 23
	4.1 Phase 1: Information for the general public	. 23 . 26
	4.1 Phase 1: Information for the general public4.2 Phase 2: Remote socialization with stakeholders	. 23 . 26 . 36
	 4.1 Phase 1: Information for the general public	. 23 . 26 . 36 . 39
5.	 4.1 Phase 1: Information for the general public	. 23 . 26 . 36 . 39 . 40
5.	 4.1 Phase 1: Information for the general public	. 23 . 26 . 36 . 39 . 40 . 40
5.	 4.1 Phase 1: Information for the general public	. 23 . 26 . 36 . 39 . 40 . 40 . 41
5.	 4.1 Phase 1: Information for the general public	. 23 . 26 . 36 . 39 . 40 . 40 . 41
5.	 4.1 Phase 1: Information for the general public	. 23 . 26 . 36 . 39 . 40 . 41 . 41 . 42
5.	 4.1 Phase 1: Information for the general public	. 23 . 26 . 36 . 39 . 40 . 41 . 41 . 42 . 44
5. 6. 7.	 4.1 Phase 1: Information for the general public	. 23 . 26 . 36 . 39 . 40 . 40 . 41 . 41 . 42 . 44 . 45
5. 6. 7. Ar	 4.1 Phase 1: Information for the general public	. 23 . 26 . 36 . 39 . 40 . 41 . 41 . 41 . 42 . 44 . 45 . 46
5. 6. 7. Ar	 4.1 Phase 1: Information for the general public	. 23 . 26 . 36 . 39 . 40 . 41 . 41 . 41 . 41 . 42 . 44 . 45 . 46 . 265

Annex 4. Schedule of socialization	events	59
------------------------------------	--------	----

Abbreviations and Acronyms

AAO	Andes Amazonía Orinoguía				
AAO	Andes Amazonía Orinoquía				
AATI ASOAINTAM	Asociación de Autoridades Tradicionales Indígenas de Tarapaca Amazonas				
ACILAPP	Asociación de Cabildos y Autoridades del Predio Putumayo				
ACIMA	Asociación de Capitanes Indígenas de Mirití Amazonas				
ACIMVIP	Asociación de Cabildos Indígenas del Municipio de Villagarzón Putumayo				
ACIPAP	Asociación del Pueblo Awa.				
ACIPSP	Asociación de Cabildos Indígenas del Pueblo Siona.				
ACITAM	Asociación de Cabildos Indígenas del Trapecio Amazónico				
ACIYA	Asociación de Capitanes Indígenas de Yaigojé-Apaporis				
ACT	Amazon Conservation Team				
ADAFROCOD	Asociación para el desarrollo afrocolombiano de la Dorada				
AFRO ORITENSES	Asociación de comunidades oritenses				
AFROVILLARBOLENSES	Fundación para la promoción y desarrollo de las comunidades afro Villa Arbolenses				
AFROASISENSE	Movimiento de negritudes de Puerto Asís por los derechos humanos de las comunidades afroasisenses				
AFROCOBA	Asociación para el desarrollo afrocolombiano del Bajo Amarón				
AFRODES	Asociación de comunidades negras de Puerto Asís				
AFROLEGUIZAMO	Asociación por los derechos de los afrodescendientes residentes en el Municipio de Leguízamo				
AFROMOCOENSES	Asociación Afromocoense				
AFROPUERTOCOLONENSE	Asociación de comunidades afrocolonense				
AFROTESALIA	Fundación para la promoción y el desarrollo de las comunidades afro de Tesalia				
AFRO-VILLAGARZÓN	Organización de la comunidad afro de Villagarzón				
AIDESEP	Asociación Interétnica de Desarrollo de la Selva Peruana				
AINZA	Cabildo organizado indígena zona Arica				
AIPEA	Asociación de Autoridades Indígenas de Pedrera Amazonas				
AIZA	Cabildo organizado indígena zona Arica				
ALTRÓPICO	Fundación Altropico				
AMIT	Associação das Mulheres Indígenas Tikuna				
ANA Brasil	Agencia Nacional del Agua de Brasil				
ANA Perú	Autoridad Nacional del Agua de Perú				
ANDI	Asociación Nacional de Industriales (Colombia)				
ANP	Áreas Naturales Protegidas				
ΑΡΙΡΟΑΤΑ	Asociación Piscícola Productora de Peces Ornamentales y Artesanales de Tarapacá Amazonas				
АРКАС	Asociación del Pueblo Kichwa				

ASCAC	Asociación de la comunidad Afrocaicidense
ASMOCUTAR	Asociación de Mujeres Comunitarias de Tarapacá
ASOAINTAM	Asociación de autoridades indígenas de Tarapacá Amazonas
ASOCIPCA	Asociación de Cabildos Indígenas de Puerto Caicedo.
ASOINGA	Asociación de Cabildos Indígenas Inga de Puerto Guzmán.
ASOMI	Asociación de Mujeres Indígenas.
ASOPASTOS	Asociación de Autoridades Indígenas de los Pastos
ASOPESTAR	Asociación de Pescadores de Tarapacá
ASSCOMAL/Rio Içá	Associação das Comunidadees Manejadoras de lagos do Rio Içá
AUNAP	Autoridad Nacional de Acuicultura y Pesca
AZCAITA	Asociación de Cabildos y Autoridades Indígenas de Tradición Autóctona del Trapecio Amazónico
AZICATCH	Asociación Zonal indígena de Cabildos y Autoridades de La Chorrera
BM	Banco Mundial
CAIOP	Consejo de Autoridades Indígenas de Orito Putumayo.
CEDIA	Centro para el Desarrollo del Indígena Amazónico
CI	Conservation International
CIMTAR	Cabildo indígena Mayor de Tarapacá
CLPI	Conservación basada en derechos y en el consentimiento libre, previo e informado
CNS	Consejo Nacional de las Poblaciones Extractivistas
COIAB	Coordinación de las Organizaciones Indígenas de la Amazonía Brasileña
COICA	Coordinadora Indígena de la Cuenca Amazónica
COINPA	Consejo indígena de Puerto Alegría
CONAIE	Confederación de Nacionalidades Indígenas del Ecuador
CORPOAMAZONIA	Corporación para el Desarrollo Sostenible del Sur de la Amazonía
CRIMA	Consejo Regional Indígena del Medio Amazonas
DIREPRO	Dirección Regional de la Producción del Gobierno Regional de Loreto
EAGS	Equipo de Administración de Garantías Sociales
EAS	Norma Ambiental y Social
EE.UU.	Estados Unidos
FCDS	Fundación para la Conservación y el Desarrollo Sostenible
FECOIBAP	Federación de Comunidades Indígenas del Bajo Putumayo
FECONAFROPU	Federación de Comunidades Nativas Fronterizas del Putumayo
FECONAMAI	Federación de Comunidades Nativas Maiyuna
FECONAMNCUA	Federación de Comunidades Nativas del Medio Napo Curaray y Arabela
FECOTYBA	Federación de Comunidades Tikuna y Yahuas del Bajo Amazonas
FEINCE	Nacionalidad Cofán
FEMA	Fiscalía Especializada en Materia Ambiental
FEPYRA	Federación de Pueblos Yaguas del Río Apayacu
FIKAPIRm	Federación Indígena Kichwa del Alto Putumayo Inti Runa
FUNPRODECAFROCVAG	Fundación para la promoción y el desarrollo de las comunidades afrocolombianas del Valle del Guamuéz

FWA	Garantía Federal Amplia
FZS	Frankfurt Zoological Society
GAD	Gobierno Autónomo Desentralizado
GAIA	Fundación GAIA
GILAT	Equipo de radiofonía
GOREL	Gobierno Regional de Loreto
IBC	Instituto del Bien Común
ICMBio	Instituto Chico Mendes para la Conservación de la Biodiversidad
IDSM	Instituto de Desarrollo Sostenible Mamirauá
IGP	Instituto Geofísico del Peru
IIAP	Instituto de Investigación de la Amazonía Peruana
INABIO	National Biodiversity Institute
INP	Instituto Nacional de Pesca
INPA	Instituto Nacional de Investigaciones de la Amazonía
IPAAM	Instituto de Protección Ambiental del Estado de Amazonas
IPIAP	Instituto Público de Investigación de Acuicultura y Pesca
IRB	Revisión de Investigación con Sujetos Humanos (Institutional Review Board
KIPARA	Asociación del Pueblo Embera.
KWE´EX KSA´W	Asociación del Pueblo Nasa.
MAATE	Ministerio del Ambiente, Agua y Transición Ecológica de Ecuador
MINAMBIENTE	Ministerio de Ambiente y Desarrollo Sostenible de Colombia
MGAS	Marco de Gestión Ambiental y Social
MINAM	Ministerio de Ambiente de Perú
Minsalud	Ministerio de Salud
MNE	Mancomunidad del Norte del Ecuador
MOWACTHA	Associação de Mulheres Indígenas Ticuna da Comunidade de Paranapara I.
MRA	Mecanismo Global de Reparación de Agravios
NCI	Naturaleza y Cultura Internacional
OCIBPRY	Organización de Comunidades Indígenas del Bajo Putumayo y Rio Yaguas
OCIMPA	Organización de Cabildos Indígenas de Puerto Asís
OEFA	Organismo de Evaluación y Fiscalización Ambiental
OIMA	Organización Indígena del pueblo Muruy del Amazonas
OINCE	Organización Indígena de la Nacionalidad Cofán del Ecuador
OINSE	Nacionalidad Siona
OISPE	Organización Indígena Secoya del Perú
OKAS	Organização Kambeba do Alto Solimões
ONAMIAP	Organización Nacional de Mujeres Indígenas Andinas y Amazónicas del Perú
ONG	Organizaciones No Gubernamentales
ONIC	Organización Nacional de Indígenas de Colombia
ONISE	Organización de la Nacionalidad Indígena Siona del Ecuador
OPIAC	Organización de los Pueblos Indígenas de la Amazonía Colombiana

ORCONEPUL	Organización de negritudes de Puerto Limón	
ORPIO	Organización Regional de los Pueblos Indígenas del Oriente	
OSC	Organizaciones de la Sociedad Civil	
OZIP	Organización Zonal Indígena del Putumayo	
PANI	Asociación de autoridades indígenas del pueblo Miraña y Bora del medio Amazonas	
PEDICP Special Project for the Integral Development of the Putumayo River Ba		
PIA	Pueblos Indígenas en Aislamiento voluntario	
PNCBMCC	Programa Nacional de Conservación de Bosques para la Mitigación del Cambio Climático	
PNN	Parques Nacionales Naturales de Colombia	
PROAmazonía	Programa Integral Amazónico de Conservación de Bosques y Producción Sostenible	
RSC	Regional Steering Committee	
SANIPES	Organismo Nacional de Sanidad Pesquera	
SAP	Programa de Acción Estratégica	
SEDECTI	Secretaria de Estado de Desarrollo Económico, Ciencia, Tecnología e Innovación del Amazonas (Brasil).	
SEMA	Secretaria del Medio Ambiente del Estado de Amazonas (Brasil)	
SEP	Stakeholder Engagement Plan	
SEPA	Secretaria Ejecutiva de Pesca y Acuicultura del Estado de Amazonas (Brasil)	
SEPROR	Secretaria de Producción Rural del Estado de Amazonas(Brasil)	
SERFOR	Servicio Nacional Forestal y de Fauna Silvestre	
SERNANP	Servicio Nacional de Áreas Naturales Protegidas (Perú)	
SINCHI	Instituto Amazónico de Investigaciones Científicas	
SSMT	Equipo de Gestión de Salvaguardas Sociales	
UEA	Universidad del Estado de Amazonas	
UFAM	Universidad Federal de Amazonas	
WCS	Wildlife Conservation Society	
WWF	World Wide Fund for Nature	

1. Introduction

This document sets out the Stakeholder Engagement Plan - SEP of the project "Integrated Management of the Putumayo-Içá River Basin." This document is part of the process of compliance with the Social and Environmental Standards of the World Bank (WB) by the Wildlife Conservation Society (WCS), the regional executing agency of the project, to comply with World Bank Standard 10, which seeks to guarantee a socially and culturally appropriate relationship with all stakeholders. It presents an analysis of the legal and judicial framework for stakeholder relations, as well as international instruments signed by the countries, the legal framework of each country, and WCS, WB and GEF policies. It characterizes stakeholders and affected parties and proposes strategies for promoting their participation in the project's socialization and consultation processes. Lastly, it defines a mechanism for addressing complaints or claims, and follow-up and monitoring tools, as well as the personnel that will carry out the activities described in this document.

1.1. Stakeholder Engagement Plan Objectives

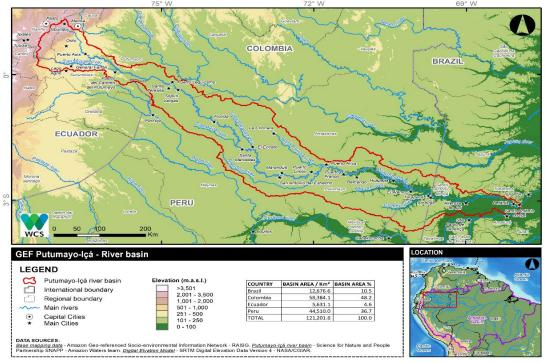
According to ESS 10, the objectives of the Stakeholder Engagement Plan are:

- Establish a systematic approach to stakeholder engagement so Borrowers can identify, build and maintain a constructive relationship with them, especially with project-affected parties.
- Assess the level of stakeholder interest in and support for the project, and allow their views to be considered in project design and environmental and social performance.
- Promote the inclusive and effective participation of affected parties throughout the project cycle with regard to issues that could have an impact on them, and provide the necessary means for such participation.
- Ensure that adequate, accessible, timely, understandable and appropriate information on environmental and social risks and impacts is disclosed to stakeholders.

The document also takes ESS 1 in relation to the assessment and management of environmental and social risks and impacts, and ESS 7 into account in relation to the identification, characterization, and participation of stakeholders that are Indigenous Peoples (World Bank, 2016), as well as the approach to social inclusion proposed in the Directive on disadvantaged people of the World Bank and the measures to be taken into account regarding the health situation due to the Covid-19 pandemic.

1.2. Project description

The project will be implemented in the Putumayo-Içá River Basin, the 10th longest tributary of the Amazon River, that is approximately 2,000 kms in length. It includes 118,000 km2, approximately 1.7% of the Amazon basin, in Colombia, Ecuador, Peru and Brazil, and flows into the Amazon River, thus connecting the Andes mountains with an intricate network of rivers, lakes and flooded forests (Map 1). The Putumayo-Içá rivers receive water from the Yaguas and Cotuhé rivers, two of the most biodiverse hydrographic basins in the world. Among the large rivers in the Amazon, the Putumayo-Içá is probably the only one that is still free-flowing, due to the lack of hydroelectric plants along its route.



Map 1 Putumayo - Içá River Basin.

In political and administrative terms, the basin involves four (4) countries: Brazil, Colombia, Ecuador and Peru. Depending to the political and administrative structure of each country, the project area includes four departments and five provinces, and at the local level, four districts, 32 municipalities, 6 cantons and 17 parishes (Table 1, Annex 1).

Supra-local jurisdictions			Local jurisdictions			
Country Departments / States Provinces		Districts	Municipalities	Cantons	Parishes	
Brazil	1			6		
Colombia	3			26		
Ecuador		1			6	17
Peru	1	1	4			
Totals	5	2	4	32	6	17

Table 1. Political and administrative jurisdictions related to the project

It is estimated that approximately 45% of the basin consists of indigenous territories of the Murui Muina, Bora, Miraña, Ocaina, Kichwa, Yagua, Tikuna, Maijuna, Secoya, Cofan, Cocama, Resigaro, Witoto, Tupi-Guaraní peoples, and Peba-Yagua, Quechua and Tucano groups in 153 communities and 60 reservations (Table 2).

Country	Communities	Reservations
Brazil	55	
Colombia		60
Ecuador	19	
Peru	79	
Total	153	60

Table 2. Number of indigenous communities and reservations in the Putumayo-Içá Basin.

It is known that there are 2 Indigenous Peoples in isolation (PIA)¹ within or near the middle basin of the Putumayo Içá River in the Río Puré National Natural Park, and there are indications of at least 4 more peoples that are yet to be confirmed. One is located south of the Putumayo River on the Colombian-Peruvian border, and at least three are to the north in the water divide of the Putumayo and Caquetá rivers, in the Predio Putumayo reservation.

In demographic terms, the basin has some of the most remote, economically disadvantaged and vulnerable communities, and the lowest population density. Demographic data for the region are only partially available due to its remoteness and the dispersion of information across national borders. It has been determined, however, that the overall population density of the basin is less than 14 inhabitants/km2, and fluctuates between 75.4 inhabitants/km2 in Colombian municipal capitals, and less than 5 inhabitants/km2 in Brazil. It is estimated that the indigenous and Afrodescendant population that will be affected by the project is 68,071 people, distributed by country as follows (Table 3):

Country	Number of persons
Brazil	11,534
Colombia	38,436
Ecuador	15,843
Peru	5,239
Total	71,106

Table 3. Distribution of the population in communities and reservations. Source: Official census.

Indigenous Peoples have inhabited the region for thousands of years and currently most live in the central part of the basin. During the second half of the last century, the upper part of the basin received large flows of other indigenous groups (Nasa, Awá, Pastos, Emberá-chami, Emberá-katio, Yanakona, and others) and peasant and Afro-Colombian migrants. Some of these groups had been displaced by violence. Their traditional livelihoods depend on fishing, hunting, timber and non-timber forest products, and agriculture, while activities such as illegal artisanal mining and the production of illicit crops are increasing in several areas.

The project will improve the capacity of Brazil, Colombia, Ecuador, and Peru to work collectively to promote the conservation and sustainable use of water and hydrobiological resources, and will mobilize local, sub-national, national and multinational actions for a comprehensive plan that will strengthen knowledge and governance in the Putumayo-Içá Basin. In particular, it will develop the organizational and management capacity of local communities and public entities; facilitate the systematic generation, management, dissemination and exchange of knowledge and information by all direct stakeholder sectors and levels; enable effective regional and cross-border dialogue, cooperation and coordination; promote and support the adaptation, implementation, management and monitoring of the efficiency of local, national and regional policies; promote several approaches to address possible effects of water pollution due to mercury and other pollutants from legal and illegal activities; and identify and strengthen sustainable management of water resources and ecosystems, including market-based and non-market-based approaches. It will also support

¹ Peoples in isolation are "peoples or segments of Indigenous Peoples that do not maintain regular contact with the majority population, and who also tend to avoid all types of contact with people outside their group." Source: Amazon Conservation Team, personal communication; based on "United Nations Guidelines for the Protection of Indigenous Peoples in Voluntary Isolation and in Initial Contact in the Amazon Region, the Gran Chaco and the Eastern Region of Paraguay: Results of consultations carried out by OHCHR in the region: Bolivia, Brazil, Colombia, Ecuador, Paraguay, Peru and Venezuela" (May 2012).

communities whose livelihoods have been affected by disease and/or social distancing measures to prevent the spread of Covid-19, through employment/livelihood-generating activities, such as community surveillance and production systems. Finally, actions related to traditional and scientific knowledge for decision-making will have a basin-wide scope; however, investment pilots will be implemented through sub-projects at technically prioritized sites whose exact location will be determined during the project.

2. Legal and judicial framework of the stakeholder relationship

The following is the general context of the legal and judicial framework of stakeholder relations at the international level and in each country, in accordance with the policies and procedures of WCS and the World Bank.

2.1. International instruments signed by the countries

With regard to participation and access to information, the respective Political Constitutions of the four countries recognize freedom of expression, access to information and citizen participation as citizens' rights. With respect to free and informed consultation with Indigenous Peoples, the four countries have ratified ILO Convention No. 169 on indigenous and tribal peoples², which seeks to ensure that countries respect the right of indigenous and tribal peoples to decide their own development priorities, insofar as it affects their lives, beliefs, institutions, spiritual well-being and lands, and to control as much as possible their own economic, social and cultural development. It stipulates that interested peoples should be consulted through appropriate procedures and, in particular, through their representative institutions, whenever legislative or administrative measures are envisaged that could affect them directly (Article 6, subsection 1.a).

The **United Nations Declaration on the Rights of Indigenous Peoples (2007)**³, sets the minimum standards of respect for the collective and individual rights of Indigenous Peoples, especially their rights to their lands, assets, vital resources, territories and resources, culture, identity and language, employment, health, education, prior consultation, and to freely determine their political status and economic development.

2.2. Legal framework by country

In view of the importance of recognizing and consolidating broad and informed participation by Indigenous Peoples in actions to be implemented by the Putumayo-Içá Project, the following is an assessment of the legal framework of Brazil, Colombia, Ecuador and Peru with regard to participation, access to information and free, informed consultation with Indigenous Peoples, in order to guarantee the participatory nature of the project. This legal framework is summarized in Annex 2.

2.2.1 Participation and access to information

 ² Ratified by 23 countries: by Peru on February 2, 1994; by Colombia on August 7, 1991; by Ecuador on May 15, 1998; and by Brazil on July 25, 2002. Accessed on October 14, 2020, ILO website: https://www.ilo.org/dyn/normlex/es/f?p=1000:11300::NO:11300:P11300 INSTRUMENT ID:312314
 ³ Adopted by Brazil, Ecuador and Peru on September 13, 2007.

Brazil:

- The Political Constitution of the Federative Republic of Brazil (1988) recognizes freedom of expression and the right of access to information (Art. 5), and calls for the creation of unique social protection systems that imply the creation and operation of municipal, state and federal administrative councils and the promotion of citizen participation in public policies.
- The Ley de Acceso a la Información Ambiental [Law on Access to Environmental Information] (Law No. 10650/2003) regulates access to public information on policies, plans and programs that may impact the environment, as well as environmental emergencies, liquid and gas emissions, and others.
- In relation to citizen participation, the Ley de Aguas [Water Law] (Federal Law No. 9433/1997) states that the management of water resources must be decentralized and involve public authorities, users and communities.
- Access to Information Law (Federal Law 12.527 / 2011) states the right of everyone to receive information of particular or collective interest from public authorities.
- Transparency Law (LC 131/2009) was created to disclose in real time the income and expenses of each public entity (with a maximum period of 24 hours) on a website.

Colombia:

- The Political Constitution of the Republic of Colombia (1991) stipulates that it is a function of the State to facilitate citizen participation in decision-making (Art 2) and that the law shall organize forms and systems of citizen participation to monitor public management (Art 270). It also guarantees community participation in decisions about the environment that may affect it (Art 78 and 79).
- The Ley de Veedurías Ciudadanas [Citizen Oversight Law] (Law No. 850/2003) establishes a mechanism that allows citizens and community organizations to monitor public management of areas, aspects and levels where public resources are used, wholly or partially.
- The Ley de Transparencia y del Derecho al Acceso a la Información [Law on Transparency and the Right of Access to Information] (Law No. 1712/2014) defines access to public information as a fundamental right, and regulates the way in which people can access public information.
- The Ley Estatutaria de Participación [Statutory Law on Participation] (Law No. 1757/2015) has provisions that promote and protect the right to democratic participation, and guarantees participation mechanisms for development planning, social policies, citizen coexistence and reconciliation, and the inclusion of the traditionally excluded population (Art. 104, subsection b).

Ecuador:

- The Political Constitution of Ecuador (2008) establishes the right of all people to freely access information generated by public or private entities that manage State funds or perform public functions (Art 18); the right to participate in the preparation of national, local and sectoral plans and policies, and development and budget agendas, and promotes citizen education (Art 83, subsection 3; Art. 100, subsections a, b, c, e).
- The Ley Orgánica de Participación Ciudadana [Organic Law on Citizen Participation] (2010) promotes and guarantees rights of citizen participation, collectives, communes, communities, Indigenous Peoples and nationalities, Afro-Ecuadorian and Montubio peoples as leaders in decision-making (Art 1) and in planning and managing public affairs (Art 29). It establishes the principles of equality, interculturality, multinationality and gender equality (Art 4).

• The Ley Orgánica de Transparencia y Acceso a la Información Pública [Organic Law on Transparency and Access to Public Information] (Law No. 24/2004), recognizes that access to public information is a people's right that is guaranteed by the State (Art 1, subsection 1), and its objectives include ensuring effective citizen participation in general decision-making and supervision (Art 2, subsection f).

Peru:

- The Political Constitution of Peru (1993) calls for access to information and the right of citizens to participate in public affairs (Art 2 and 31), and states that neighbors have a right and duty to participate in municipal government in their jurisdiction.
- The Ley de los Derechos de Participación y Control Ciudadanos [Law on Citizens' Rights to Participation and Oversight] (Law No. 26300/1994) governs citizens' rights to participate and monitor in accordance with the Constitution (Article 1) and stipulates that the rights include taking the initiative in establishing municipal and regional laws and regulations (Art 2, subsections b and d).
- The Ley de Transparencia y Acceso a la Información Pública [Law on Transparency and Access to Public Information] (No. 27806/2002) promotes transparency in State acts and governs the right of access to information.
- The Ley Marco del Sistema Nacional de Gestión Ambiental [Framework Law of the National Environmental Management System] (Law No. 28245/2005) strengthens the participation of civil society in environmental management to encourage the inclusion of representative private organizations and civil society in environmental decision-making.
- The Ley Orgánica de Gobiernos Regionales [Organic Law of Regional Governments] (Law No. 27867/2003 and Law No. 28056/2003); the former contains mechanisms for promoting citizen participation and public transparency and the latter establishes the framework for participatory budgeting, and promotes mechanisms and strategies for civil society participation in budgetary programming, and monitoring and oversight of public resources management.

2.2.2 Consultation with Indigenous Peoples

Although the countries ratified Convention 169, the development of their national regulatory frameworks and the application of the right to prior consultation occurs at different levels, and in general, it follows international standards⁴.

Brazil: The country has not created a specific national regulatory framework; however, it does have a few autonomous regulations and procedures that Indigenous Peoples utilize to exercise their rights.

- The chapter of the Political Constitution of the Federative Republic of Brazil entitled "The Indigenous" (Dos Índios) and article 68 of the Transitory Constitutional Provisions Act refer to territorial rights of Afro-Brazilian communities
- Legislative Decree ratifying Convention 169 (Decree No. 143/2002).

⁴ IWGIA (2019). Autonomous protocols for prior consultation. New paths for self-determination by Indigenous Peoples in
LatinLatinAmerica.AccessedonNovember6,2020.Link:https://www.iwgia.org/images/documentos/Protocolos_autonomicos_de_Consulta_Previa.pdf.

 Autonomous consultation protocols developed by Indigenous Peoples, based on their rights to autonomy and self-determination⁵.

Colombia: Prior consultation was implemented through sectoral norms and the corresponding legal instruments developed by the Inter-American Court of Human Rights - IACHR and the Constitutional Court. Some Indigenous Peoples and Afro-descendant communities have created relationship protocols containing strategies for exercising consultation rights, since there are differences between peoples that make it difficult to standardize a process governed by a general law. However, this initiative is not supported by the Department of Prior Consultation of the Ministry of the Interior⁶.

- Political Constitution of Colombia, articles 1, 7, 63, 287, 329 and 330, with provisions on the rights of Indigenous Peoples and the right to prior consultation.
- Law approving Convention 169 (Law 21/1991)
- Sectoral laws: The General Environmental Law No. 99/93 states that the exploitation of natural resources must occur after consultation with indigenous and Afro-descendant communities. Law 70/1993 recognizes black communities as an ethnic group and calls for their participation in the design, preparation and evaluation of environmental, socio-economic and cultural impact studies. Decree No. 1320 regulates prior consultation with indigenous and black communities for the exploitation of natural resources in their territories.
- Decree No. 1397/1996 created the Comisión Nacional de Territorios Indígenas and the Mesa Permanente de Concertación (MPC) [National Commission for Indigenous Territories and the Permanent Coordination Board] with indigenous organizations, and states that one of its functions is to arrange a transitory procedure and whatever is necessary to ensure participation, consultation and agreement with specific Indigenous Peoples until the regulatory decree is issued.
- Presidential Directive No. 001/2010 specifies actions that require consultation and those that do not, and mechanisms for carrying it out.
- Decree 2893/2011 creates the Dirección de Consulta Previa en el Ministerio del Interior [Prior Consultation Department of the Ministry of the Interior], responsible for directing consultation processes.
- Decree 2613/2013 and Presidential Directive 10/2013 aim to link public institutions to the Prior Consultation Department and indirectly regulate prior consultation.
- Decision of the Constitutional Court T-063/19.

Ecuador: The right to prior consultation is recognized in the Political Constitution. There are also sectoral norms and regulations that recognize this right, and the Constitutional Court of Ecuador has defined criteria to be observed in consultation processes. There is a draft Law on prior consultation, which has been criticized due to the lack of participation by Indigenous Peoples.

- Articles 56, 57 and 398 of the Political Constitution establish the right to prior consultation.
- Resolution No. 304/1998 ratified Convention 169.

⁵ Specific consultation protocols: Wajãpi People, Pueblo Munduruku, Juruna (Yudjá) da Terra Indígena Paquiçamba da Volta Grande do Rio Xingu, Indígenas do Território do Xingu, Waimiri Atroari, Kayapó-Menkragnoti associados ao Instituto Kabu, Montanha Mangabal, Krenak, Indígenas Munduruku e Apiaká do Planalto Santareno, Tekoa Itaxĩ Mirim – Guarani Mbya, Quilombolas de Jambuaçu Moju, Communities of Pimental e São Francisco, Quilombolas de Abacatal/Aurá.

⁶ It is argued that it would cause the disaggregation of the processes and that differential treatment of each group is guaranteed with prior consultation. However, an analysis byIWGIA (2019) considered that regional protocols focus on rights to autonomy and self-determination, not on guidelines for prior consultation processes.

- Decree 1247/2012 establishes the regulations for free, prior and informed consultation for bidding and allocation processes involving hydrocarbon areas and blocks. However, an analysis by the Foundation for Due Process showed that the Decree contains provisions that are incompatible with international standards and others; it circumscribes consultation as an instrument of participation and information (OXFAM, 2018)⁷.
- Sectoral rules and regulations that recognize the right to consultation:
 - Article 58 of the Ley Orgánica de Recursos Hídricos, Usos y Aprovechamiento del Agua [Organic Law of Water Resources, Water Use and Utilization]
 - Articles 81 to 83 of the Ley Orgánica de Participación Ciudadana [Organic Law of Citizen Participation]
 - Articles 87 to 91 of the Mining Law
 - Article 141 of the Código Orgánico de Organización Territorial [Organic Code of Territorial Organization].
 - Decree 1247/2012 establishes the regulations for Free, Prior and Informed Consultation in bidding and allocation processes of hydrocarbon areas and blocks.
 - Decree 1040 refers to participation regulations in the Environmental Management Law and regulations of the Ministry of Environment, and applies to other development projects in other sectors of the economy.

Peru: Prior consultation is implemented through a specific law and its regulations. Furthermore, the Peruvian Constitutional Court recognizes the binding nature of Inter-American Court jurisprudence and the pronouncements of the ILO. Compliance with international standards in applying the right to prior consultation is weak, for example, with respect to how projects or standards that should be consulted are determined.

- Articles 2, 19, 88, 89, 149 and 191 of the Political Constitution of Peru refer to the rights of Indigenous Peoples, which serve as the basis for prior consultation.
- Legislative Resolution N ° 26253/1993 approved Convention 169. It entered into force in 1995.
- Ley del derecho a la consulta previa a los pueblos indígenas u originarios [Law on the right to prior consultation of indigenous or native peoples] (N° 29785/2011)
- Regulations of the Law on the Right to Prior Consultation of Indigenous or Native Peoples (Legislative Decree No. 001-2012-MC/2012)

2.3. World Bank Policies

The World Bank has developed environmental and social policies and standards to support projects in receiving countries⁸. With respect to disclosure of information, consultation and stakeholder participation, it requires Borrowing countries to provide sufficient information on possible risks and impacts of the project according to the specifications of the Environmental and Social Standards - ESS 10, and that Stakeholder involvement should be proportional to the risks and impacts to which

⁷ Due Process of Law Foundation, OXFAM. 2018. Implementation of Consultation and Free, Prior and Informed Consent. Comparative experiences in Latin America and discussions on a consultation law in Mexico. Accessed 06 November 2020, website of the Due Process of Law Foundation:

http://www.dplf.org/sites/default/files/informe_sobre_consulta_y_cpli_mexico_final_web.pdf

⁸ World Bank (2016). World Bank Environmental and Social Framework. Accessed October 21, 2020, WB website: <u>http://pubdocs.worldbank.org/en/345101522946582343/Environmental-Social-Framework-Spanish.pdf</u>

affected communities are subjected⁹. Moreover, it recognizes the importance of open and transparent interaction with affected stakeholders, and establishes provisions for participation during project formulation and execution through meaningful consultation processes that allow stakeholders to express their opinions and Borrowers to consider and answer them. Finally, it stipulates that each Project shall have a specific mechanism for handling complaints or claims, which may include formal and informal mechanisms and arrangements that allow concerns to be addressed quickly and efficiently with cultural relevance and without cost or remuneration.

2.4. WCS Policies on Participation and Consultation

WCS policies and procedures are designed to guarantee that conservation actions are consistent with the best practices of social safeguarding and comply with international human rights standards, such as the World Bank Environmental and Social Framework, the United Nations Declaration on the Rights of Indigenous Peoples, and the Belmont Report on Ethical Principles and Guidelines for the Protection of Human Subjects of Research. This includes the creation of effective and lasting partnerships with Indigenous Peoples and local communities, based on their rights to land and resources and guaranteeing their full participation through the *Free, Prior and Informed Consent (FPIC)* process in decisions relating to the management of natural resources governed by the state, and to ensure that they are not involuntarily displaced, either physically or economically. In 2009, WCS also approved the document "Conservation and Human Rights: A Framework for Action,"¹⁰ containing a set of principles on respecting and promoting world human rights standards in the course of its conservation work that highlight stakeholder engagement as a critical component.

2.5 GEF Policies

Since 1996, GEF has adopted a Policy on Public Participation¹¹ that contains provisions for ensuring that civil society participates in the projects it finances. Its principles state that effective public participation should contribute to the social, environmental and financial sustainability of projects, that it is the responsibility of the country and the Executing Agency to ensure public participation, and that a budget should be assigned for that purpose in the project. It also indicates that public participation should include dissemination of information, consultations and stakeholder participation, the latter being people, groups or institutions with an interest in the results of a project or that could be affected by it¹².

3. Stakeholder identification and analysis

For the purposes of this document and in accordance with ESS 10 of the World Bank (World Bank, 2016), "interested party" is understood to be individuals or groups that:

⁹ The World Bank may participate in consultation activities to understand the concerns of affected parties and how the Borrower will address them in the project design and mitigation measures, and supervise their implementation (World Bank, 2016).

¹⁰ WCS (2009). Conservation and Human Rights: A Framework for Action. Accessed 21 October 2020, on the WCS website: <u>https://www.wcs.org/about-us/literature/conservation-and-human-rights</u>

¹¹ GEF (2015). Policy on Public Participation in Projects Funded by the Global Environment Facility (GEF). Accessed 21 October 2020, GEF website:

https://www.thegef.org/sites/default/files/documents/Public_Involvement_Policy_Spanish_Feb_18_2015_0.pdf ¹² Stakeholders include the Government of the recipient country, executing agencies, entities in charge of carrying out the project, groups hired to carry out project activities and/or consulted during the different stages, beneficiaries, groups of people who may be affected, and other civil society groups who may have an interest in the project (World Bank, 2016).

- a) are affected or may be affected by the project (**parties affected by the project**), including parties that are likely to be affected by actual impacts or potential risks to their physical environment, health, safety, cultural practices, well-being or means of subsistence. These stakeholders can include individuals or groups, as well as local communities, women's organizations and private producer associations,
- b) are more likely to be affected by project impacts or may be more limited than others in their ability to reap the benefits of the project (vulnerable and disadvantaged groups),
- c) may have an interest in the project (other stakeholders), which may be due to its location, characteristics, impacts or aspects related to the public interest. They may include, for example, regulators, public officials, the private sector, the scientific community, academics, other civil society organizations, and cultural groups.

3.1 Affected parties

Eighty three grassroots organizations representing Indigenous Peoples, Afro-descendants, artisans, women and fishermen were identified (Table 5). Regarding indigenous communities, the SEP will deal with levels of organization of the communities and reservations in order to reach first level organizations (community level), and also involve higher levels of the organization (Table 6). The project recognizes that within each of these population groups, there are others more vulnerable and disadvantaged such as young people, the elderly or people with disabilities, who will be identified in each of the three phases of socialization that have been proposed. The execution of the Project will respect the organization of indigenous and Afro-descendant peoples of the Basin, that have traditional leaders for decision-making in their territories through their Councils of the Elders, Territorial Governments, and others.

Turne of easiel ester	Country					
Type of social actor	Brazil	Colombia	Ecuador	Peru	Total	
Indigenous Peoples	13	17	2	6	38	
Afro-descendant people		19			19	
Fishermen	7	3		7	17	
Women	3	4	1		8	
Craftsmen	1 ¹³				1	
Total	24	43	3	13	83	

Table 5. Number of grassroots organizations according to the sector they represent by country.

Table 6. Levels of organization of indigenous communities and reservations.

Country	Organic levels			
	First level	Second level	Third level	Total
Brazil	55	8	5	68
Colombia	15	1	44	60
Ecuador		19		19
Peru	32	47		79
Total	102	75	49	226

¹³ Tikuna Içaense Indigenous Crafts Center.

Organizations that represent a large number of communities or reservations in the project area by country are: FECONAFROPU and FECOIBAP, in Peru; OZIP, in Colombia; and FEINCE in Ecuador (Table 7). It should be noted that many communities are not represented by these organizations and it will be necessary to contact them if they are affected by the project.

Country	Indigenous organizations			
Ecuador	FEINCE (represents 14 Cofán communities) and OINSE (represents 5 Siona communities).			
Brazil	COIAB, ACISPO, AMIT, OKAS, ACIK, FOCCIT, Federação Kokama Kukamira, Associação Kaixana, Instituto Ngütapa, Bet.ânia-Mekünare, Organização Indígena dos Kokama do Amazonas, Ass. Vila Alterosa, Ass. Vila Betânia			
Colombia	ACILAPP, ACIMA, ACITAM, AIZA, ASCINVAGUA, ASOAINTAM, ASOCIPCA, ASOPASTOS, AZCAITA, AZICATCH, CIMTAR, COINPA, CRIMA, OIMA/CIMPUM, OZIP, OPIAC, PANI.			
Peru	FECONAFROPU (represents 23 communities); FECOIBAP (10 communities); FECONAFROPU/FEKIMMEP (7 communities); OISPE (3 communities); OCIBPRY (3 communities); FECONAMNCUA (2 communities); OISPE (2 communities)			

Table 7. List of indigenous organizations by country.

At the regional level, indigenous organizations are represented by the Coordinadora Indígena de la Cuenca Amazónica [Indigenous Coordinator of the Amazon Basin] (COICA) and at the country level, AIDESEP (Peru), ONIC (Colombia), CONAIE (Ecuador) and COIAB (Brazil). These governance systems are the channel for the engagement process.

Colombia has 19 organizations that represent the Afro-descendant population of the Basin (Table 8). In Peru (Loreto) and Brazil, a small percentage of the population identifies as Afro-descendant (4% of the population of Santo Antônio do Içá, according to the Instituto Brazileiro de Geografia e Estadística), but they do not have their own territories or established organizations. For Ecuador, no information is yet available to determine whether there are Afro-descendant communities specifically settled in the Basin. This information will be verified when Project implementation begins in the field.

Organization	Number of persons represented
Afromocoenses	1,315
AFROPUERTOCOLONENSE	394
AFRODES	986
AFRO ORITENSES	1,253
ASCAC	3,084
ADAFROCOD	172
AFROCOBA	126
AFROLEGUIZAMO	1,642
Afrotesalia	578
AFRO VILLARBOLENSES	587
FUNPRODECAFROCVAG	976
AFROASISENSE	992
Organización de la comunidad afro de Villagarzón	1,040
ORCONEPUL	1,509

 Table 8. Organizations that represent the Afro-descendant population in Colombia.

Community councils: Ranchería, San José de los Pinos, Tesalia, Versabal and Puerto Limón.	
Overall Total	14,654

Other important organizational structures include the representatives of artisanal fishermen: 7 private community associations in Brazil, 3 in Colombia and 7 in Peru (Table 9). No registered associations were found in Ecuador. It is important to mention that there are many groups associated with agricultural, fishing and productive activities; however, this information needs to be specified and validated in the field during the implementation of the project.

Table 9. Organizations representing private associations or communities of Artisanal Fishermen in Brazil, Colombia and Peru.

Country	Organizations				
	ASSCOMAL/Rio Içá (representa a 76 pescadores), Associação de Pescadores de Santo				
	Antônio do Içá, Colônia de Pescadores de Santo Antônio do Içá, FEPESCA, Colpesca-SPO,				
Brazil	Ass. Pescadores de São Paulo de Olivença, Sindicato dos Pescadores do Amazonas.				
Colombia	Asociación de Pescadores del Río Putumayo en Puerto Asís, ASOPESTAR and APIPOATA				
	Asociaciones de Pescadores y Procesadores Artesanales – APPA: Arahuana, Fronteras				
	Vivas, Lleego, Los Bufeos del Yaguas, Los Catalanes del Putumayo, Los Cocodrilos, Los				
Peru	Delfines del Muntúm.				

3.2 Vulnerable and disadvantaged groups

As indicated above, there are Indigenous Peoples in the Putumayo-Içá Basin that are not represented by the organizations shown in Table 7. Additionally, in Auto 004 of 2009, the Constitutional Court of Colombia, identified that the Indigenous Peoples Siona, Murui, Kichwas, Awa, Korebaju, Embera Chami, Inga, Camëntsá, Kofán, Nasa, Yanacona and Pijaos in the department of Putumayo, are at high risk of physical and cultural extermination as a consequence of the Colombian armed conflict and the environmental effects related to the expansion of crops for illicit use, mining and hydrocarbon exploration and exploitation. This may increase their vulnerability and limit their ability to express themselves, and participate in and benefit from the project. Consequently, efforts will be made to ensure that direct communication channels are established with communities that may be affected in any way by Project activities, according to their organizational structures (Council of Elders, etc.); the recognition of early warnings on the risks of physical and cultural extermination and the protection measures in the territories; and articulation with other entities and initiatives to protect the rights of Indigenous Peoples.

Indigenous women in Latin America often face diverse and repetitive forms of historical discrimination that combine and overlap, and expose them to greater vulnerability in all aspects of their daily lives. According to ECLAC (2015), indigenous women experience a higher incidence of poverty, receive lower incomes, have few opportunities to access the labor market and less schooling, which results in high illiteracy rates, lower life expectancies, higher infant and maternal mortality, and less access to sanitation and drinking water¹⁴. They also have limited access to social programs and services, little participation in political processes and social marginalization, which is why their voices and participation are usually limited, in addition to the scarcity of laws and public

¹⁴ Economic Commission for Latin America and the Caribbean - ECLAC. 2014. Indigenous Women. New protagonists for new policies. Population Division and Division of Gender Affairs. Editorial CEPAL. 34 p. In: https://repositorio.cepal.org/bitstream/handle/11362/36779/1/S2014351 es.pdf

policies aimed at addressing their particular problems¹⁵. This occurs despite the fact that indigenous women are recognized as the protectors and guardians of cultural values and the guarantors of the permanence of their peoples. The Project will seek to recognize the contributions, capacities and potential of indigenous women as active agents of change, and encourage their participation and that of their organizations, shown in the following (Table 10)¹⁶:

País	Organización
	Associação das Mulheres Indígenas Ticuna (AMIT) de Porto Cordeirinho
Brasil	Organização Geral das Mulheres Indígenas Tikuna do Alto Solimões.
	Rede das Mulheres Indígenas do Estado do Amazonas - Makira-Êta
	Grupo de sabedoras Nimaira Uaii Jagiyi Nimaira Uaii Jagiyi.
Colombia	Asociación de Mujeres Indígenas Ariana de la Comunidad de Puerto Nuevo.
Colombia	Asociación de Mujeres Comunitarias de Tarapacá – ASMUCOTAR.
	Asociación de Mujeres Indígenas ASOMI.
Perú	Organización Nacional de Mujeres Indígenas Andinas y Amazónicas del Perú – ONAMIAP Programa Mujer de la Organización Regional de los Pueblos Indígenas del Oriente -ORPIO Programa Nacional Mujer de la Asociación Interétnica de Desarrollo de la Selva Peruana - AIDESEP Mujeres lideresas de la Federación de Comunidades Nativas del Ampiyacu - FECONA Comités de vigilancia conformados por 180 mujeres Mujeres organizadas en las comunidades Tres Esquinas y San Martín, para el manejo y comercialización de arahauana

Table 10. Women's organizations in Brazil, Colombia and Peru.

No information on women's associations was found for Ecuador, which will be validated during project implementation.

Considering the situation of women within the Basin, the Project has a Gender Action Plan that will promote an approach that includes gender issues, taking into account particular needs, priorities, power structures, situation and relationships between men and women to address them in the design, implementation and evaluation of activities. In this way, the project seeks to ensure that women and men have the same opportunities to participate and receive the benefits for their empowerment.

Finally, as was mentioned previously, there are Indigenous Peoples in voluntary isolation in the Basin. These peoples are affected, among other things, by mercury residues deposited in rivers due to illegal mining in some parts of the basin, which leads to serious contamination of fish that are later consumed by the inhabitants. These peoples are deemed a vulnerable population, and it is a

 ¹⁵ Inter-American Commission on Human Rights (IACHR). 2017. Indigenous women and their human rights in the Americas. p.157. ISBN 978-0-8270-6658-8. In: http://www.oas.org/es/cidh/informes/pdfs/MujeresIndigenas.pdf
 ¹⁶ De La Cruz, P. 2015. Ferias de Chagras en la Amazonia colombiana, contribuciones a los conocimientos tradicionales y

al intercambio de productos de asociaciones indígenas y mujeres de Tarapacá. [Chagras Fairs in the Colombian Amazon, contributions to traditional knowledge and the exchange of products of indigenous associations and women of Tarapacá.] 218 p. In:

https://www.researchgate.net/publication/287205299_Ferias_de_Chagras_en_la_Amazonia_colombiana_contribucion es_a_los_conocimientos_tradicionales_y_al_intercambio_de_productos_de_las_asociaciones_indigenas_y_de_mujeres _de_Tarapaca

priority for the Project to consider the EAS 7 to adopt the appropriate measures to recognize, respect and protect their territories, lands, health and culture, as well as measures to avoid any unwanted contact with them as a result of the project.

3.3 Other stakeholders

Table 11 shows the stakeholders and their roles. It should be noted that some of these parties will be directly involved in the implementation of the project, as indicated below:

Table 11. Project stakeho Sector	Country	Organizations	Role				
	Brazil	SEMA, ANA Brasil	Key actors in the formulation of policies				
National authorities	Colombia	Minambiente	and regulations, and in strategic issues such as land use, planning and watershed				
authorities	Ecuador	MAATE	management, promoting coordination with				
	Peru	MINAM, ANA Perú	sector policies and programs.				
State,	Brazil	SEPROR / SEPA IPAAM SEDECTI	Articulation of Project results in line with regional priorities. Participation in regional and local policies				
departmental or regional	Colombia	Corpoamazonía	and initiatives. Support for the development and				
authorities	Ecuador	INABIO	implementation of cross-border actions. Support for the generation of information and knowledge.				
	Peru	IIAP	Beneficiaries of some project interventions.				
Authorities with	Brazil	ICMBio SEMA	Identification and implementation of activities for the effective management of				
special territorial jurisdiction	Colombia	PNN	strategic conservation areas for water security and provision of ecosystem				
Protected natural areas	Ecuador	Sistema Nacional de Áreas Protegidas	services. Beneficiaries of some of the project's				
	Peru	SERNANP	interventions				
	Brazil	Rainforest Foundation, INPA, UEA, UFAM, IDSM, WWF Brasil, Field Museum, Museu Magüta, CNS					
Scientific, academic and NGO entities	Colombia	SINCHI, FCDS, ACT, Fundación GAIA, Tropenbos, WWF Colombia, CI Colombia, The Field Museum, FZCS	They contribute knowledge and experience to applied research in the project region.				
	Ecuador	WWF Ecuador, NCI					
	Peru	CEDIA, IBC, The Field Museum, FZCS, Rainforest Foundation, WWF Peru					
Local authorities	All Countries	All those whose political and administrative jurisdiction is identified in Table 1 and Annex 1.	Support for the implementation of project activities. Beneficiaries of some project interventions				

Table 11. Project stakeholders and roles.

Sector	Country	Organizations	Role
		Indigenous and Afro-	The most vulnerable sector due to their
		descendant organizations,	levels of poverty and the fact that their
Local communities		associations of artisans,	cultural identity and livelihoods are
and populations		fishermen, women, and	associated with forests and rivers.
		others.	Main beneficiaries of the project
			Alignment of investments with best
			practices and promotion of business
Productive sectors (e		Productive sectors (e.g.	opportunities in coordination with public
Private sector		ANDI - Colombia, and	sector entities.
organizations		others)	Financial resources and relations with
		others)	funding sources.
			Beneficiaries of project results that will
			strengthen their practices.

3.3.1 Private sector

The Project will engage the private sector by supporting community producer organizations and working with companies whose business is linked with the basin's natural resources use.

Within component 1, relevant private sector representatives will be invited to participate in the relevant thematic groups that will serve as discussion platforms to build the shared vision and where the strategic plan for the basin will be designed. This will foster dialogue and collaboration with productive community organizations and bring private sector perspective into the forum.

For component 2, the Project provide technical assistance to private sector companies involved with activities that could lead to water contamination in order to generate agreements and promote sustainable best practices. For the design and piloting of an early warning system, the private sector will play a crucial role as project partner. The system will trigger communication with local and regional emergency attention agencies, indicating the need to initiate contingency plans and, above all, prioritize attention to local communities located along the affected areas. To successfully implement this approach, the project will work with private companies providing technical assistance to improve their contingency plans.

Also, within component 2, the strengthening of productive value chains, via subprojects, will involve various private stakeholders with specific roles: (i) local private producer organizations as key beneficiaries (with special emphasis to strengthen women led organizations); (ii) private investors, providing capital and knowledge on business development, entrepreneurship and marketing; (iii) private research institutions, offering scientific knowledge; (iv) regional environmental authorities aligning project activities with their Green Business programs that establish alliances with potential private buyers; and, (v) other local NGOs and private institutions that will share lessons learned from similar experiences in the region. The project will develop market analysis to assess the feasibility of selected products to connect to markets with a differential price that reflects their origin and sustainable practices. The analysis, with guidance from private sector partners, will involve the identification of potential challenges and opportunities, and innovations to improve access to markets.

During project preparation, the team identified potential private companies interested in marketing goods at a premium price that recognizes and encourage sustainable practices. One of the companies identified is Natura, the largest Brazilian multinational cosmetics company, which uses

mainly local Amazonian products like Castanha (*Bertholletia excelsa*), Açaí (*Euterpe oleracea*), Ucuuba (*Virola Surinamensis*), Patauá (*Oenocarpus bataua*), camu camu (*Myrciaria dubia*), and involves local communities in its value chains. Natura has initiatives in some areas of the Brazilian Amazon within the Putumayo-Içá basin and hopes to expand its operations to Peru, Ecuador and Colombia. Its participation will be key for the commercialization of NTFPs in the area.

Private community producer organizations will also benefit from the market place and courses led by environmental authorities like Colombian Corpoamazonia, to strengthen their capacity to establish business with the private sector under fair trade agreements.

As part of the fisheries management plans, the Project will provide support to private local community organizations to design and develop business plans and feasibility analysis giving them the tools to reach private investors willing to support sustainable value chains of natural resources.

The Colombian Private Sector National Association (ANDI) participated during the project design to identify areas of common interest between the project and their environmental objectives. They have identified the basin as a priority area due to its high biodiversity value and committed to provide funding to the project.

Finally, the Project, in collaboration with GEF GOLD projects, will seek to establish alliances with private gold companies in joint efforts to ensure gold traceability, responsible sourcing, and support awareness related to the negative impacts of mercury use.

4. Stakeholder engagement strategy

The Participation Program of the GEF Putumayo-Içá Project aims to encourage and ensure stakeholder participation in the identification of benefits and opportunities of the Putumayo-Içá Project by reflecting on the value of the biodiversity and cultural wealth of the Basin. All actors are key and their interactions are essential in order to align the objectives, activities and work plan. The formulation of the project has begun with multiple stakeholders, which will ensure that the process is participatory and inclusive throughout the 3 phases.

The first phase initiated consultations and virtual workspaces in January 2020, with stakeholders in the four countries to formulate the Putumayo-Içá Project. Key stakeholders for the project include indigenous and Afro-descendant populations, as well as women and youth. However, due to the Covid-19 pandemic, face-to-face consultations with these communities were not possible during the first phase. For that reason, given the governance networks described above, and literacy, language and accessible media conditions, we are proposing a second phase of virtual socialization between the end of 2020 and the first half of 2021, and a third phase of face-to-face socialization in 2021, that has initiated as travel conditions allow, in order to ensure that these social actors participate.

The communication and socialization of the Project, in the three phases, will be carried out taking into account the following emphasis and audiences: (i) The internal communication between the team and the implementing partners such as environmental authorities, academy, NGOs, Research Institutes, in each of the countries to be informed about the progress of the project and support the decision-making; (ii) communications with local and indigenous communities to strengthen capacities (including private producer organizations / associations), spaces and channels to present their needs and expectations about the project's activities; (iii) external communications that will

promote and disseminate project information to a wider public (local authorities, NGOs, Research Institutes, private and business sectors, as well as communities not directly benefited), and to raise awareness on key issues such as the impacts of water pollution on the ecosystems and inhabitants of the Basin. This will be maintained throughout the project in order to promote dialogue between stakeholders based on a common knowledge base to support informed decision-making (Figure 1).

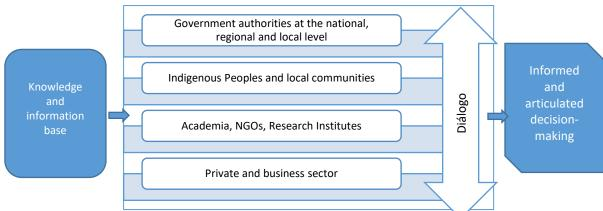


Figure 1. Information and knowledge flow for socializing the Putumayo-Içá Project with stakeholders.

4.1 Phase 1: Information for the general public

Phase 1, implemented in January 2020, included 65 virtual meetings with government entities (national and regional), research institutes, NGOs and the private sector. The categories were (i) thematic meetings for each of the project components and related topics, (ii) Technical Committees, with Focal Points from the four Countries, the World Bank, WCS and (2) representatives for each component, in a decision-making scenario, and (iii) country level meetings facilitated by the WCS team. During thematic meetings between June and September 2020, representatives of fifty-four (54) organizations from the four (4) Countries actively participated in the preparation of the project, supported the collective construction of the theory of change, and made technical contributions.

(i) Thematic meetings

Thirty two thematic meetings were held in accordance with the components of the project (Table 12). These collaborative work spaces involved technical experts from government agencies of the four participating countries, coordinators and technical experts from NGOs working in the Putumayo - Içá basin, the World Bank and WCS. The WCS work team coordinated each meeting and two representatives were selected from among the participants to facilitate discussions and accompany the presentation of progress reports to the Technical Committees. The average attendance during thematic meetings was 55 delegates from more than 35 institutions, and the main topics addressed included the theory of change, activities and sub-activities, definition of the geographic area of intervention and pilot projects, results and indicators, logical framework and risks (security, Covid 19, etc.).

Stakeholder participation was ensured in the following manner:

• The parties were invited well in advance, and the methodology and topics to be discussed at each meeting were explained. Participants were thus able to prepare for each session and bring their suggestions and questions.

- An agenda was presented at each meeting, and always included plenty of time for discussion so that all participants could provide feedback.
- A chat was enabled during all meetings so that people who did not wish to open their microphones could write.
- The emails of the facilitators of each component were enabled to receive suggestions, comments, questions, etc., on each of the topics discussed.
- Each thematic group had a virtual space on Google Drive, where stakeholders could access presentations, minutes of meetings and working documents to advance together asynchronously, according to commitments made at each meeting.

The principal outcome of these workspaces was to advance the joint, participatory development of Project objectives, activities and sub-activities, including an initial approach to selecting potential areas for implementing the Project (and selection criteria), based on all the contributions and points of view of the participating organizations from countries, and to ensure that they were reflected in the project documents. Furthermore, participants were informed during work sessions about adjustments made in response to their contributions. Progress and adjustments were also recorded in files available on the virtual space of <u>Google Drive</u>.

Component	Number of participants	Institutions
1. Information and knowledge	53 delegates 28 institutions	Fundación Altrópico, ACT, WB, CORPOAMAZONIA, FCDS, FZS, GAD of the Province of Sucumbíos, Gaia, Provincial Government of Sucumbios, INPA, IIAP, IGP, INABIO, MINAMBIENTE, MINAM, MAATE, PNN, PROAmazonía, PNCBMCC, SEDECTI, SEMA, SERNANP, SERFOR, SINCHI, The Field Museum, UEA, WCS, WWF.
2. Governance	56 delegates, 28 institutions	Fundación Altrópico, ANA, WB, PNN, COIAB, FCDS, CORPOAMAZONIA, Fórum de Desenvolvimento Integrado e Sustentável da mesorregião do Alto Solimões, FZS Peru, GAIA, GOREL, IBC, INP, IPIAP, MINAMBIENTE, MINAM, MAATE, MNE, ProAmazonia, PNCBMCC, Secretaria de Estado de Desenvolvimento Econômico, SEDECTI, SEMA, Sepror, SERNAP, SINCHI, The Field Museum, UEA, WCS, UFAM.
3. Pollution reduction	55 delegates, 28 institutions	ANA, WB, Specialized Prosecutor for Environmental Matters, CORPOAMAZONIA, Fundación Altropico, FCDS, FZS Peru, GAIA, SINCHI, INP, IPIAP, MINAMBIENTE, MINAM, MAATE, Ministerio de Salud, Ministerio del Ambiente, MNE, OEFA, PNN, PROAmazonia- UNDP, PEDICP, SEMA, SERNAP, SERNANP, UEA, Universidade do Estado do Amazonas, WCS, WWF.
4. Production alternatives	66 delegates, 30 institutions	ACT, AUNAP, ANA, WB, CEDIA, CORPOAMAZONIA, DIREPRO, Fórum de Desenvolvimento Integrado e Sustentável da mesorregião do Alto Solimões, Altrópico, FCDS, FZS Peru, GAIA, IDSM, IBC, INP, Instituto Publico de Investigaciones Acuicola y Pesquera, Sinchi, MINAMBIENTE, MINAM, MAATE, Ministerio del Ambiente - Dirección General de Estrategias sobre los Recursos Naturales, PNN, Prefectura de Sucumbios, PROAmazonía, PNCBMCC, SEMA, Sepror, SERNANP, The Field Museum, UEA, WCS, WWF.

Table 12. Organizations involved in formulating the PAD.

(ii) Technical Committees

Three (3) Technical Committees met (on June 24, August 5 and September 23, 2020, with representatives from MINAMBIENTE, MAATE, MINAM and SEMA, representatives of components, the World Bank and WCS. The Committees helped socialize the progress of each component and permitted decision-making on the scope and activities of the project. During these events, representatives of each of the components presented the main results of the meetings and described some of the difficulties encountered in the project.

The following aspects were taken into account to ensure that the events were successful and the expected results were achieved:

- Joint preparation of the agenda to cover all their relevant issues. Agendas always included a space for discussion so that all participants could present their opinions, make suggestions and give feedback.
- Open communication was maintained with focal points during the formulation process, and all their concerns regarding the project were addressed.
- Meeting dates, methodology and topics for discussion were agreed with the focal points well in advance, so that participants could prepare for each session and bring suggestions and questions.
- A chat was enabled during all events so that people who did not wish to open their microphones could write.
- Facilitators' emails were enabled to receive suggestions, comments, questions, etc., on each of the topics discussed.

In addition to achieving direct and effective dialogue to update and provide feedback on progress, the main results of the Committees also included (i) validation of formulation processes, (ii) agreements about the results and progress of themes, (iii) consensus on critical project issues and (iv) resolution of bottlenecks encountered during the project formulation process.

(iii) Meetings by Country.

Thirty one (31) internal meetings were held in each country (Table 13), with government institutions, NGOs and the private sector.

Country	Number of meetings	Number of participants	Participating institutions
Colombia	8	45	MINAMBIENTE, AUNAP, The Field Museum, Fundación GAIA, PNN, SINCHI, Minsalud, ACT, ANDI, WWF, FZS, FCDS, CORPOAMAZONIA, CI Colombia.
Ecuador	5	23	Dirección de Biodiversidad, GAD de la Provincia del Carchi, Gobierno Autónomo Descentralizado Provincial del Carchi, INABIO, IPIAP, MAATE, Reserva Ecológica Cofan Bermejo, Secretaria Técnica de la Circunscripción Territorial Especial Amazónica.
Peru	16	73	ANA, CEDIA, Coordinación FEMA, DGANP SERNANP, Participativa DGCA MINAM, DIREPRO, FEMA Coordinadora Nacional de Fiscalías Ambientales, The Field Museum, GOREL – ARA, IBC, IGP, IIAP, MINAM, OEFA, PEBDICP, PlanetGOLD, PNCBMCC, SANIPES, SANIPES Iquitos, SANIPES, SERFOR, SERNANP, Unidad de Monitoreo de la Fiscalía Especializada en Materia Ambiental de Loreto, WWF, FZS

Table 13. Number of meetings and participants in internal meeting of each Putumayo-Içá Basin country.

Country	Number of meetings	Number of participants	Participating institutions
Brazil	2	19	COIAB, Fórum de Desenvolvimento Integrado e Sustentável da mesorregião do Alto Solimões, INPA, SEDECTI, SEMA, Sepror, UEA.

The principal objective of these meetings was to discuss and reach consensus on country positions regarding Project themes prior to Thematic Meetings led by MINAMBIENTE, MAATE, MINAM and SEMA. The WCS work team provided support and facilitated the meetings held to answer potential questions regarding the process and provide inputs for country discussions. The agenda of each meeting was prepared and circulated in advance to ensure that invited stakeholders participated. Likewise, chats were kept open during meetings to receive all participants' contributions, and open communication was maintained after the events to receive questions, comments and feedback on the process. As a result of these meetings, each country advanced with the review and feedback on the design of project components, and consolidated their technical contributions, their political priorities and progress on other processes under a country vision, which the delegates presented during thematic meetings.

4.2 Phase 2: Remote socialization with stakeholders

The design of a strategy to socialize the project proposal with stakeholders began in October 2020, with priority given to Indigenous Peoples, Afro-descendant communities, fishermen's associations, and women's and artisans' organizations, which are key stakeholders of the project; they could not be contacted due to biosecurity restrictions implemented in the region by the Governments of the four countries and by indigenous organizations and local communities in response to the Covid-19 pandemic. This strategy was be implemented between November 2020 and April 2021, according to the work plan shown in Table 14. It is important to highlight that organizations and indigenous and local communities will be contacted throughout the formulation of the project through the virtual and face-to-face mechanisms defined in this Plan, and considering Covid-19 sanitary measures and others that are relevant in the territory, such as security. In this sense, for Phase 3, face-to-face interactions are prioritized, which can have a greater impact on the socialization strategy and stakeholder involvement. Virtual meetings will continue to be held with those stakeholders who have the tools and who allow it.

Activity	Responsable	Oct.20	Nov.20	Dec.20	Jan.21	Feb.21	Mar.21	Apr.21
Identification and prioritization of dissemination channels and target audience	WCS, BM, Goverments*							
Definition of information and key messages to be shared	WCS							

Table 14. Phase 2 Work plan for remote socialization with stakeholders in the Putumayo-Içá Basin.

Preparation and dissemination of communications	WCS, Goverments				
Planning and development of virtual socialization spaces	WCS, WB, Governments				
Design and dissemination of communication pieces	WCS				
Respond to indigenous organizations	WCS				

* Governments are delegates of GEF focal points in MINAMBIENTE, MAATE, MINAM and SEMA.

Socialization activities extended for an additional time to the initially planned due to the following events:

- In March 2020, in Ecuador the Ministry of the Environment and the Secretariat of Water (Senagua) merged, creating the Ministry of Environment and Water.
- In November 2020, a new Minister and Vice Ministers of Environment were appointed in Colombia. In the same month, in Peru Martín Vizcarra was dismissed as President
- In November 2020 and later in September 2021, the Brazilian focal point in charge of supporting the Project preparation changed.
- These changes required setting up new meetings with the incoming officials to present the project.
- In December 2020, a new variant of Covid 19 was traced in the state of Amazonas (Brazil). On January 28, 2021 the first case was identified in the border area with Colombia, and in the following weeks in Peru. According to the Colombian Ministry of Health, this new variant has a higher speed of contagion, so in addition to being in Brazil, Colombia and Peru, it is possible that it has spread or could spread to Ecuador, especially in areas of interest of the project. This implied new restrictions that extended the virtual activities in the project until the health situation evolves favorably. In April, the contagion situation has continued to rise and mobility restrictions have been extended.
- In April 2021, presidential and congressional elections were held in Peru. After the presidential inauguration, which took place in July 28, 2021, the team established contact with the new government to present the project and the progress in the formulation.
- Between February and March 2021, indigenous organizations in Ecuador (Siekopai Nationality and ONISE) made changes to their Governing Council. Therefore, it was necessary to share information about the project with the new indigenous authorities. The FONAKISE organization also made changes to its Governing Council at the end of June of 2021.
- In mid-March 2021 the Minister of Environment and Water resigned, causing additional changes in technical personnel. Additionally, between February and April of 2021, Ecuador held presidential elections, and the new president and Assembly took possession on May 24. This implied new changes with respect to ministers and authorities.

Three axes were defined for organizing and advancing the project's socialization process. The first axis provides basic information and general knowledge to stakeholders about what the project is, and its importance for communities living in the Basin, and also provides spaces for answering questions about the process and receiving comments. The second axis promotes stakeholders' understanding of their role in the Project, so that they can take ownership and participate in its activities. Finally, the third axis coordinates work schemes and joint dialogue and highlights the benefits of the project and related work (Figure 2).

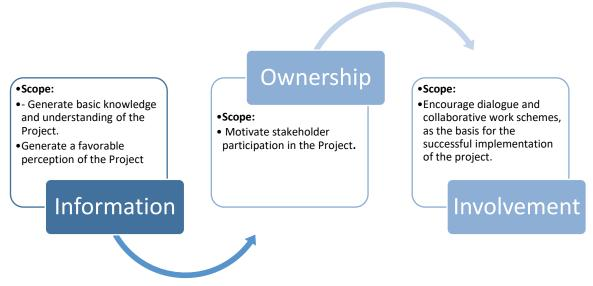


Figure 2. Axes of the strategy for socializing the Putumayo-Içá Project with stakeholders during Phases 2 and 3.

In Phase 2, the strategy includes the generation and dissemination of Project information through several one-way and two-way communication channels. The best channels for the stakeholders (target audiences) will need to be identified for this dissemination, and it is essential to move towards assertive dissemination that will become effective information, help position the Project among the parties, and generate trust. Furthermore, it is hoped that government actors and NGOs that already have access to communities will help with the dissemination through their own web pages, and share Project information and documents.

The team was able to define the information and key messages to present the project's objective, its components, benefits, key partners and contact mechanisms to receive inquiries, comments and suggestions, and define virtual meeting spaces (Table 15). It is important to note that although communication materials will be prepared for use in the four countries, there may be media and/or communication materials that may or may not be prioritized depending on the needs in each country.

Discussion lines for messages	Media	Communication materials
Basic knowledge of the Project	Website:	Presentations.
and associated key concepts.	www.cuencaputumayoica.com Virtual platforms Social networks Virtual meetings	Informative pieces for social networks. Short videos.

Table 15. Means and channels for face-to-face socialization of the Project with indigenous and local communities.

Benefits and opportunities of the Project for communities.	Virtual platforms Social networks Website	Informative pieces for social networks. Short videos.
Proposed measures to mitigate potential risks and impacts	Workshops Printed materials	Infographics Presentations
Importance of traditional knowledge to preserv the natural and cultural diversity of the Basin.	Social networks	

Based on the above, the project designed messages and communication pieces with organized, relevant and culturally appropriate information, based on the following considerations:

- Spanish and Portuguese have been the main languages of the messages as they are most commonly used by local inhabitants and organizations of the Basin. However, for monolingual communities that speak only the native language, messages will also be broadcast in their respective languages. According to the prior assessment, 25 native languages are spoken in the Basin and shared by indigenous communities in 2 or more countries (Table 16).
- Clear, simple and concise language has been used and technical terms avoided, so that target audiences can easily understand and replicate the messages.
- To achieve greater impact and credibility, messages recognize cultural values and appeal to the communities' role and social responsibility in the Basin's management, enhancing engagement towards the Project's objective.

The communication pieces can be found on <u>Google Drive</u> and on the project website, in the "<u>nuestras noticias</u>" section.

Coordination with the governance networks of Indigenous Peoples and Afro-descendant communities, and fishermen's, women's and artisans' organizations has initiated and will be encouraged to ensure two-way communication in order to enhance the socialization and replicability of messages, and address concerns and comments from audiences. The project website has a comment section and telephone contact information for that purpose.

Countries	Shared native languages	Linguistic Family	
	Ticuna/tikuna	Yurí-tikuna	
Brazil, Peru and Colombia	Murui-muinani/uitoto	Witoto	
	Kukama – kukamiria	Tupí-guaraní	
	Baniwa	Arawak	
	Jupda/jupde/hup	Nedeburg	
Brazil and Colombia	Yuhup Nadahup		
Brazil and Colombia	Bará, Barasana, Desano, Karapana, Makuna, Piratapuyo, Siriano, Tukano, Tuyuca	Eastern Tucano	
	Yeral, nheengatú	Tupí-guaraní	
	Siona (secoya)	Western Tucano	
Ecuador and Colombia	Kofán	Independent	
	Inga	Quechua	
Ecuador, Peru and Colombia	Kichwa/Quichua	Quechua	
Peru and Colombia	Yagua	Peba-yagua	

Table 16. Cross-border languages in the Putumayo-Içá Basin. Source: Own preparation with information from Instituto Caro y Cuervo, 2020.

Countries	Shared native languages	Linguistic Family
	Bora	Bora
	Ocaina/Okaina	Witoto
	Andoque/andoque	Independent
	Resígaro	Arawak

Finally, it should be noted that the design and implementation of this strategy ensures Free, Prior and Informed Consent, in accordance with the political and regulatory framework of each country, ILO Convention 169, and the main principles of socialization and consultation processes, including timely information, transparency, interculturality, confidentiality, and others. The adoption of informed consent will be made when completing the face-to-face phase of socialization, taking into account that virtual consultations cannot follow all these procedures.

Regarding the potential channels and dissemination mechanisms, the following have been used in the first months of 2021:

(i) Written communications

Since the main target audience in this phase is indigenous and local communities, communication in the four (4) countries began with formal written communications to leaders of the respective organizations that represent them (Table 17), in order to establish a first contact and to invite them to the first virtual meeting on February 4 2021. In addition, Table 18 shows the progress made in Phase 2, regarding the virtual socialization with different stakeholders by country.

Table 17. C	Organizations	to be	contacted	in	Phase 2.
-------------	---------------	-------	-----------	----	----------

Country	Organization
Brazil	ACIK, ACISPO, AMIT, ASSCOMAL/Rio Içá, Associação de Pescadores de Santo Antônio do Içá, COIAB, Colônia de pescadores de Santo Antônio do Içá, FEPESCA, OKAS, Org. Indígena Kokama do Amazonas.
Colombia	OZIP, Mesa Permanente del Pueblo Kofán, Asociación COINPA Puerto Alegría, CIMPUM - Consejo indígena pueblo Muruy, AIZA - Asociación indígena Zona Arica, CIMTAR Tarapacá, ASOAINTAM.
Ecuador	FEINCE, ONISE, FONAKISE, Nacionalidad Siekopai.
Peru	AIDESEP, ORPIO, FIKAPIR, OISPE, ECA SIECO PAI, ECA ÑUKANCHIPA SUMAK SACHA, ANECAP, FECONAFROPU, FECOIBAP, OCIBPRY, FECONAMAI, FEKIMMEP, ONAMIAP.

Table 18. Progress in pase 2 implementation, by January 31 2022.

Country	Progress
Colombia	 Written communications, signed by the Ministry of Environment and Sustainable Development - MINAMBIENTE and WCS, were sent to the following prioritized organizations for Phase 2: OZIP, Mesa permanente del pueblo Cofán, COINPA Puerto Alegría Association, CIMPUM, AIZA, CIMTAR, ASOAINTAM. Through the communications, these organizations were invited to participate in the virtual meeting space (Webinar) on February 4, 2021. Individual meetings were held with the representatives of the Mesa permanente del pueblo Cofán, COINPA and ASOAINTAM on January 26, CIMPUM on January 27, CIMTAR on January 28, February 18, March 12 and April 30, and AIZA on February 4 and April 6. It is important to highlight that CIMTAR has shared the following prioritized initiatives to

	I
	be considered by the Project: 1. Strengthening the poultry raising system in the region; 2. Recovery and promotion of traditional crops, native seeds and the knowledge of traditional agriculture; and 3. Construction of ponds for fish reproduction (ornamental
	and for consumption).
	• Informative pieces with information about the project have been sent via WhatsApp to the representatives of these organizations (February 23, and March 10, 18 and 23, 2021).
	 Information about the project, website and video of the webinar on February 4 were
	shared to the emails of indigenous organizations (February 10 and 23, 2021).
	 Meeting with representatives of Corpoamazonia, to coordinate their support to share information about the project through its channels (webpage, Twitter, among others). April 9, 2021.
	• On April 21, 2021, the Project was presented at the XXVIII meeting of the Technical
	Committee of the Trinational Program for conservation and sustainable development of the protected areas corridor PNN La Paya - ZR Gueppí - RPF Cuyabeno. During this committee, meeting points were identified between the Project and the Trinational
	Program, on which it is expected to work collaboratively.
	• On May 11, 2021 the Project was presented to the Committee for the fight against the illicit exploitation of mining deposits, mainly focused on the subcomponent 2.1. Water and environmental pollution associated with mercury and other contaminants.
	 On June 11 the Project was presented to the Putumayo Forestry Rountable. During this meeting, the organizations expressed their interest in participating in the project and provided information and suggestions to present the Project to the Amazon Forestry Rountable, among others.
	On July 21 the Project was presented to Vision Amazonia Program. Issues highlighted
	were: empowerment of indigenous and local communities including the recovery of traditional knowledge for biodiversity conservation, the strengthening of local institutions, and the articulation between economic and social sectors to improve the quality of life and generate opportunities.
	 On August 4 the Project was presented to the general public through the virtual space (Facebook Live) called "Miércoles de biodiversidad", led by Corpoamazonia.
	 On September 16 a meeting to update the project was held with NGOs and
	representatives from the private sector: Alisos (Colombia), FCDS (Colombia), Amazon
	Conservation Team (Colombia), Sociedad Zoológica de Frankfurt (Colombia and Perú),
	ANDI (Colombia), Natura&Co (Brasil), Centro de Innovacion Cientifica Amazonica (Perú) and TNC (Regional).
	 Activities of the subcomponent "Mitigation of pollution impacts" were socialized in the virtual seminar "Impacts of mercury on the environment and human health", organized by the FCDS in the framework of the Amazon Regional Alliance for the reduction of the impacts of gold mining (October 27, 28 and 29, 2021).
	 On December 9, 2021, a virtual meeting was held with ANDI (Colombia), in which of
	opportunities for joint work in the Putumayo-Içá Basin were discussed, based on an
	initiative led by ANDI, with the participation of the private sector and SINCHI. The
	initiative include topics related to the hydrological, physicochemical and biological
	characterization of aquatic ecosystems and their relationship with riparian human
	societies, for the generation of conservation and management guidelines.
	• Stakeholders identified as affected parties were contacted to present the project in a
	general way. Plans for face-to-face socialization with indigenous organizations were
Ecuador	 suspended due to the Covid emergency in the country. A plan was designed to hold virtual meetings to share information with indigenous organizations (December, 2020). During January 2021, the organizations were consulted about the best communication
	channels to share information with local communities. Radio messages and printed

	•	booklets were the main resources identified. Once produced, these will be sent to the organizations and will be distributed through the leaders of the communities. The radio message about the project was broadcast through the network of stations of the Coordinator of Popular and Educational Community Media of Ecuador - CORAPE. Some indigenous organizations also maintain agreements with local radio stations, which will also contribute to the socialization and dissemination phase. In March, virtual meetings were held with the indigenous leaders of the four participating organizations (03/10 - ONISE; 03/12 - FONAKISE; 03/20 - SIEKOPAI; 03/20 + 03/27 - FEINCE). The second meeting with FEINCE was postponed and moved until 04/10 due to complications in the organization's agenda. In these spaces, general information about the project was shared, including details about the activities that are proposed with the communities. Questions were answered and the communication resources were shared (radio messages, booklets, videos) to be distributed with the other members of the indigenous nationalities. Additionally, the printed booklets were sent to indigenous organization. For their distribution in the territory. This process was personally in charge of the presidents of FONAKISE and ONISE. In relation to FEINCE, the delivery and socialization of information about the project in the territory was in charge of a technician from the Foundation for the Survival of the Cofán People, an ally of the indigenous organizations. Regarding the Siekopai Nationality, the shipment and delivery of the printed cards was coordinated to a relative of the organization's president. Communication with this organization is the only one with which intermittences are recorded, because there is not a very good signal on the cell phone or the internet. In general, indigenous organizations requested to socialize the project in their territories, because not all communities have internet services to hold a virtual meeting. In the socialization proces
		Women's Committee – CODEMUS, receiving their interest in participating in the project.
	•	Written communications were sent to 12 organizations by the Ministry of the
		Environment - MINAM. To date, 10 have been contacted. Five organizations have requested a face-to-face presentation of the project, mainly due
	•	to non-familiarity with virtual platforms.
	•	Virtual meetings have been held with 6 organizations, including national (AIDESEP,
		ONAMIAP, ANECAP), regional (ORPIO) and local (FECONAFROPU and OCIBPRY) organizations.
	•	The possibility of disseminating informational material on WhatsApp and through
		community peripherals or transmission of material in radio format in certain sectors,
Perú		free of charge, is being analyzed, taking into account the mobilization restrictions
	•	established by the governments. On October 14, 2021, a meeting was held with UNDP Peru, the Peruvian Ministry of
		Foreign Affairs, the General Directorate of Environmental Land Management of the
		Ministry of Environment of Peru, SERNANP and the technical team of WCS Colombia and
		Peru, during which the GEF Putumayo-Içá Basin project was socialized and the UNDP
		Peru team presented its progress in governance and productive alternatives in the
		Putumayo Basin in Peru. UNDP communicate interest to collaborate with the project in the governance and productive activities.
	•	the governance and productive activities. Two virtual meetings were held with MINAM, on October 15 and November 26, 2021.
	-	The progress in the project design was updated based on these meetings and the

	MINAM facilitated a virtual meeting with the Regional Government of Loreto (GOREL), held on December 17, 2021. In this meeting the project was presented, and received interest from GOREL, who agreed to socialize the following documents: (i) Border Integration Zone Plan, (ii) Documents of the public investment projects - Putumayo Special Project, and (iii) Socialization spaces convened by the Directorate of Instruments for Land Management of MINAM.
Brazil	 Written communications to indigenous organizations were sent in December 2020, signed by WCS and the Secretariat of the Environment of the State of Amazonas (SEMA). In December 2020, four meetings were held with IDAM (Instituto de Desarrollo Agropecuário del Amazonas / Santo Antônio do Içá Office), Museu Magüta, Instituto Ngütapa and IDSFB (Institute of Sustainable Development of Fonte Boa). The organizations contacted expressed their interest in the project, requesting to keep them informed of the updates, highlighting their interest in face-to-face meetings. However, due to the COVID emergency in the Amazon, no face-to-face meetings with local communities have been scheduled so far. In February 2021, 3 meetings were held with SEDECTI, AWAS and OKAS. It is highlighted that the indigenous organizations expressed their interest in participating in the project, as an opportunity to expand their actions for cultural rescue, resource management and local development processes, among others. New organizations present in the Putumayo-Icá basin in Brazil have been mapped, mainly organizations of artisanal fishermen, women and artisans. Communication with these groups has been carried out mainly via WhatsApp, due to access restrictions in the area. Communication pieces of the project (videos, radio message, brochure) have been disseminated through WhatsApp. To date, no comments or concerns have been received from these organizations. In June they were contacted again to follow up on the receipt of the socialized information, inquiring about possible remote (telephone) or face-to-face meeting spaces. In May 2021 3 virtual meetings were held with the Ministry of Agriculture (MAPA/DFA/AM), the National Water Agency (ANA) and the National Indian Foundation (FUNAI). MAPA mentioned initiatives in the border region focused on the control of fishing and the illegal trade of piracatinga (Calophysus macropterus) and government programs to support family farming. Wi

(ii) Virtual meetings with indigenous organizations

To initiate a dialogue and promote the participation of prioritized indigenous organizations as interested parties, a virtual meeting was held on February 4. During this meeting the objectives of the project, main components, benefits and opportunities were presented. In addition, comments and questions were received and the website was shared as a communication mechanism between the project team and the general public. The meeting (webinar) was held through the Amazon Information and Dialogue Platform (PID Amazonia), with transmission by zoom and Facebook, with a total of 153 participants (101 on Zoom and 52 on Facebook). Indigenous organizations from the four countries were invited to this event, with the participation of WCS, the World Bank, focal points from the four countries and NGOs. Four panelists were invited, one from each country, experts in

the main topics of the project who, through guiding questions, allowed the participants to inform the scope, importance and benefits of the project. A short video was made with general information about the project and digital pieces with the information of the virtual meeting, which were previously shared. The results of the meeting can be found at Annex 3.

In addition, in each country, telephone calls have been made with representatives of indigenous organizations. In <u>Colombia</u>, meetings were held with the Mesa permanente del Pueblo Cofán, COINPA and ASOAINTAM on January 26, CIMPUM on January 27, CIMTAR on January 28 and February 8, and with AIZA on February 4. After the virtual meeting (February 4), communication pieces have been shared with the representatives of these organizations through email and WhatsApp, including the contact details of the project (email, website), the video of the virtual meeting. Also, their requests for information and contributions have been attended (Table 18). To date, CIMTAR and AIZA representatives have expressed their interest in creating a new virtual meeting space, to update the progress and next steps in the project formulation process. In May it is expected to define dates for this space according to the availability of the representatives. An invitation will be exteded to other organizations that wish to participate.

In <u>Peru</u>, between January and March 2021 virtual meetings were held with indigenous organizations at the national (AIDESEP, ONAMIAP, ANECAP), regional (ORPIO) and local (FECONAFROPU and OCIBPRY) levels. During the first meetings, general information about the project, the identifies problem, agencies involved and the communication channels were shared; and in the second meetings the components, subcomponents and activities, potential benefits, and key aspects such as the Gender Action Plan were presented. In the second round of meetings, comments and contributions were obtained from the organizations in these aspects: a) ensure the strengthening of indigenous organizations, especially at the local level, to participate in governance groups and platforms; b) take into account the Life plans of the communities, c) establish alliances with national and regional programs implemented by indigenous organizations for the surveillance of the territory, d) ensure the protection of traditional knowledge for the maintenance of traditional uses; e) maintain communication with the organizations to update the progress in the formulation, approval and implementation of the project; and f) consider the organizations in the planning and development of the socialization of the project in the territory.

In <u>Brazil</u>, virtual meetings were held with the organizations IDSFB, IDAM-SAI, Ngütapa, Museu Magüta, SEDECTI, AWAS and OKAS. These organizations expressed their interest in the project and in keeping up-to-date with its progress. Especially in the case of indigenous organizations such as AWAS, they highlighted that the project constitutes an opportunity to strengthen themselves in priority actions such as cultural rescue and natural resource management.

In Ecuador, at the end of November 2020, phone calls were made to contact the indigenous organizations FEINCE, ONISE, FONAKISE. In these spaces, general information about the project was shared. In January, these organizations were invited to the webinar (February 4) and were identified the most effective communication channels to reach local communities. In addition, a meeting was held with the Secoya Nationality on March 20 and meetings with the Siona Nationality were held on February 23 and March 10. Additionally, printed booklets were sent to indigenous organizations for its distribution in the territory. Based on these interactions, the indigenous organizations informed their interest in the project and in holding face-to-face meeting spaces in their territories. On the other hand, FONAKISE expressed its interest in sending a communication addressed to the Project team to evaluate the possibility of expanding the project's area to include communities that are not located on the Putumayo River Basin. To date, this communication has not been received.

(iii) Dissemination activities

In addition to the main webinar in which the project was presented, other activities are planned to socialize the project to a wider audience. In this regard, efforts have been made to identify additional opportunities for dissemination, such as forums, festivals, symposiums, congresses, among others. However, in the first quarter of 2021, the potential organizations or events do not have an agenda yet. In this regard, support has been requested from the focal points, who will consult on possible venues to include the presentation and socialization of the project, either with governmental and other entities. Likewise, the focal points will also suggest additional stakeholders to be included, whose participation is relevant and who express their intention to attend the webinar or be informed through another of the strategies proposed. This document will be updated with the new events as they occur.

On April 21, the project was presented, together with representatives of the World Bank, at the meeting of the Technical Committee of the Trinational Program for Conservation and Sustainable Development of the Corridor of Protected Areas of Colombia, Ecuador and Peru. At this meeting, the participants expressed their interest in the project and willingness to join forces.

(iv) Webpage

As one of the main strategies, the WCS communications team led the construction of the project website, www.cuencaputumayoica.com, launched on February 4, 2021, during the first virtual meeting with indigenous organizations. This webpage contains strategic information regarding the project, its components, update of progress, general geographic location, participating entities, among others. In addition, the website has been promoted as a communication channel with the general public, enabled to receive questions, suggestions and comments. Initially the webpage is in Spanish and later it will be enabled in Portuguese. During the planning phase of the structure and contents of the website, feedback was received from the Focal Points during a meeting held on January 21 and via email, and the final approval was received on February 3, 2021.

It is important to highlight that since virtual communication mechanisms in general are not formally recognized by indigenous communities, face-to-face meetings that can be held in Phase 3 for this audience have been prioritized. These meetings will be held taking into account the technical note of the World Bank "Public consultations and participation of interested parties in operations supported by the World Bank when there are limitations for holding public meetings "(March 20, 2020).

(v) Mobile

To establish an official communication mechanism of the project for telephone contact and WhatsApp, WCS opened a telephone account (mobile +57 315 7784256) on March 18. From this communication channel, progress in the formulation of the project has been reported, and communication pieces have been sent to the indigenous organizations prioritized in Phase 2 and to the different key actors of the project (8 recipients from Brazil, 19 from Peru, 23 from Ecuador and 11 from Colombia). In adittion, this channel has been enabled to receive opinions, suggestions and questions from the different actors, in order to give them answers.

It is important to highlight that the different messages and informative pieces have been sent in Spanish and Portuguese, with the following information: video of the webinar (March 17), radio spot with image (March 19), primer (March 24) and video of the project (April 8).

To date, no responses, comments or feedback to the information submitted have been received, but the following interactions stand out:

- On March 15, a representative of AIZA (Colombia) requested information to learn more about the project. This request was answered by the same means.

- On April 8, the NGUTAPA Institute (Brazil) wrote directly and their phone number was stored in the broadcast list. This Institute has sent general information about its work, which is not directly related to the project.

- On April 11, a Ngutapa representative asked how his community participates in the project, to which he was informed that the project is currently in the design stage and specific areas of development have not been defined. Finally, an invitation was extended to provide their contributions or comments for the project through the mechanisms enabled for this purpose.

4.3 Phase 3: Socialization and face-to-face dialogue with stakeholders.

During this phase, that started in the second part of 2021 and in parallel with phase 2, face-to-face activities - meetings and workshops – have been conducted with indigenous communities, Afro-descendants and fishermen's and women's organizations, among others, in order to strengthen socialization and feedback to the Project in a collaborative and inclusive construction process. Face-to-face events have been conducted in coordination with the Project's respective partner institutions in each country, to provide technical, logistical and operational support for socialization with the participation of the corresponding communal, territorial and regional governments. Printed and digital media information has been delivered in these meetings, and a record of the receipt of supplies is kept. Minutes of these meetings have been recorded and disemminated through mechanisms acceptable to the participants.

This phase, has initiated with a few meetings, carefully planned and will be progressively implemented in accordance with the official COVID 19 risk monitoring systems of each country, and in line with the instructions and decisions of the organizational structures of local communities. In all cases, biosecurity measures have and will be implemented in these meetings according to the protocols of national and local authorities and the executing institutions. The team will also review through official reports from the national authorities of each country to remain informed regarding the impact of Covid 19 in the Putumayo-Içá Basin. Figure 3 provides a map of Covid 19 effects for each country, according to official information available on November 1, 2020. As of October 4th, 2021, within the Project area more than 67,000 people have been infected with the virus, of which over 1,800 have died¹⁷.

Due to Covid-19 restrictions, some of the face-to-face events will have to be conducted early at the start of implementation of the project. Socialization events will continue to happen based on three strategies:

- Continue virtual meetings when appropriate
- Conduct face-to-face meetings in places where it is allowed and the is no risk of Covid-19 for participants

¹⁷ https://redamazonica.org/covid-19-panamazonia/ This data corresponds to information from the areas of Brazil (Alto Salimoes), Colombia (Leticia, Puerto Leguizamo-Solano, Mocoa Sibundoy), Ecuador (Sucumbios), Peru (San Jose Amazonas).

- Work in collaboration with local authorities to socialize the project in the events that they are organizing

In addition to potential Covid-19 restrictios, some areas in Colombia, Ecuador and Peru have publicorder issues that restrict the access. This restriction is expected to finish in May 2022 after the presidential elections in in Colombia.

A schedule with more socialization events can be found at Annex 4. Table 19 presents progress on face-to-face socializations until January 31, 2022.

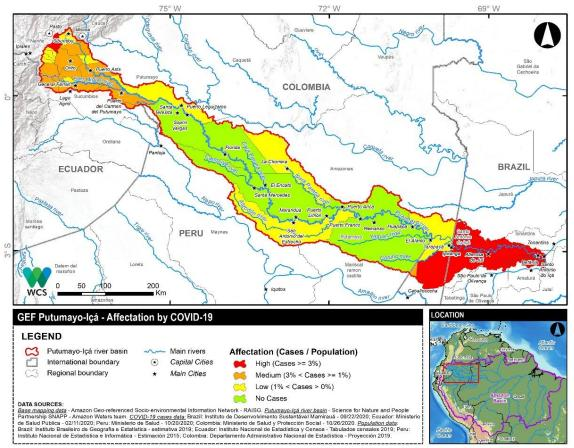


Figure 3. Effects of COVID 19 in the Putumayo-Içá Basin. Own preparation - WCS, from the following sources and information cut-off dates: Instituto de Desenvolvimento Sustentável Mamirauá - Brazil (September 22, 2020), Ministry of Public Health - Ecuador (November 2, 2020), Ministry of Health - Peru (October 20, 2020) and Ministry of Health and Social Protection - Colombia (October 26, 2020).

Table 19. Progress of the implementation of phase 3 by January 31, 2022

Country	Progress
Colombia	 Project socialization workshop in Mocoa (Putumayo). In this workshop the project was presented to mayors (municipalities of Santiago, Puerto Caicedo, Villagarzón, Leguízamo, Colón, Puerto Asís, Orito), Putumayo government, Secretary of Agricultural Development and Environment, Chamber of Commerce, AUNAP, IAKU Monitoring Group, with the participation of Corpoamazonia, PNN and SINCHI. Working groups were generated to obtain feedback on the different components of the

Country	Progress
	 project, with special emphasis on the collaborative mapping of initiatives in the region on the topics of interest of the project (September 30, 2021). Meeting on October 1, 2021 in Mocoa (Putumayo) with the Alliance of Women Weavers of Life Putumayo, which brings together 65 women's organizations. At this meeting the project was socialized and the Alliance's lines of work were presented, identifying potential points of articulation between the two processes, especially taking into account the gender approach Meeting with the green business team of Corpoamazonía (Mocoa, Putumayo) during which component 2 of the project was socialized, with emphasis on the subcomponent of sustainable production and support for the sustainable and equitable use of natural resources. The potential articulation with the green business strategy within the framework of the project coordinated by Corpoamazonía and UNDP was discussed. Meetings on October 8 and 19 with the FCDS technical team during which the project proposal on mercury contamination was reviewed, and the FCDS socialized the progress of the project "Strengthening regional collaboration to address the impacts of mercury contamination in the
	 Amazon" of the Amazon Sustainable Landscape (ASL) program countries Meeting on November 3, 2021 in Mocoa, Putumayo, with the Strategic Planning Coordination of OZIP. In this meeting the project components were discussed, highlighting the opportunities and mechanisms for joint coordination with indigenous and local communities planned from the project to promote their effective participation, considering the important role of these communities in the conservation of the Basin.
Ecuador	 Meeting, on December 14, 2021 in Lago Agrio, in which the Project was socialized to representatives of the Provincial Government of Sucumbios, the MAATE technical office in Sucumbios and the ProAmazonía program.
Perú	• The first week of November 2021, WCS conducted a field trip with the Field Museum to El Estrecho and the community of El Remanso. During this field trip, a project socialization meeting was held with local government stakeholders (DIREPRO, MINAGRI, SERNANP, CIFOR, etc.) and the Federation of Indigenous Communities of Lower Putumayo - FECOIBAP.
Brasil	 From December 4 to 12, 2021, a field trip and four (4) socialization workshops were conducted in the city of Santo Antônio do Içá and in the three most important villages (vilas) of the Içá River. The activities were supported by the technical team of WCS Brazil, Field Museum, SEMA, SEDECTI, Secretaria do Meio Ambiente e Turismo de Santo Antônio do Içá (SEMAT), Secretaria de Produção e Abastecimento de Santo Antônio do Içá (SEMPA), MAINUMA (Federação de Mulheres Indígenas do Alto Solimões) and SEDUC. These workshops included participatory mapping of initiatives, projects and organizations at different levels, related to the areas of interest of the project in its different components, identifying information gaps, risks and opportunities to be taken into account in the project. Among the main results of this socialization, the following are highlighted: 306 people from 30 organizations attended the 4 workshops, 69 organizations identified and mapped that operate in the basin, 77 types of resources and activities identified, Opportunities and challenges identified, Links were generated with local and regional institutions.

The production and dissemination of messages and communications through channels identified in Phase 2 (radio, social networks, instant messaging applications, and others, Table 16) continue, and

additional pieces have been developed as shown in Table 20, to be also disseminated through the web pages and social networks of the Project's social entities. Additionally, in Colombia the following organizations will be contacted in this Phase: OPIAC, Association of Mirití Indigenous Captains, ACILAPP, ATICOYA (Tikuna, Cocama and Yagua Association), ACIPS, APKAC, PANI Association, ACITAM; AZCAITA, CRIMA, OIMA and AINZA.

In addition, fundamental aspects of the project, such as its objective, components and benefits, its potential risks and impacts will be socialized, as well as the corresponding measures for risk mitigation that are described in project instruments such as the MGAS and the Planning Framework for Indigenous Peoples. After the Project has been socialized according to Phase 2 and 3 proposals, the corresponding project instruments will be updated if needed based on the processes and final results of the socialization. In addition, the project webpage will keep active to receive comments and questions so it becomes the main channel for an interactive permanent participation. Once the socialization phase is conducted as planned for phase 2 and 3, relevant project documents will be updated to include results of the socialization.

Discussion lines for messages	Media	Communication materials
Basic knowledge of the Project	Workshops	Presentations.
and associated key concepts.	Website:	Maps
	www.cuencaputumayoica.com	Brochure
	Social networks	Executive summaries
	Printed materials	Posters
Benefits and opportunities of	Radio	Informative pieces for social
the Project for communities.		networks.
		Short videos.
		Podcasts
Proposed measures to mitigate	Workshops	Infographics
potential risks and impacts	Printed materials	Presentations

Table 20. Means and channels for face-to-face socialization of the Project with indigenous and local communities.

4.4 Participation during the implementation of the Project.

It is essential to ensure timely and effective stakeholder participation in order to achieve positive stakeholder outcomes. Therefore, project implementation and formulation will take place in a highly participatory manner with stakeholders, using a dialogue, consensus and participatory model. Given the restrictions mentioned earlier, not all relevant stakeholders will be able to participate in the face-to-face socialization events of phase 3, however socialization events will still be conducted early into project implementation before the implementation of project activities. This is expected to generate and consolidate a collaborative and trusting relationship with stakeholders and encourage them to interact, discuss and share knowledge. With this approach, the main objective is to control stakeholder expectations through good communication and a firm agreement on the regional scope and limitations of the project, and continuously highlight the value of diverse and inclusive participation in decision-making as the basis for open communication and transparency to ensure that the Project begins and is implemented legitimately.

With this purpose, the Project team recognizes Indigenous Peoples, Afro-descendants and local communities as stakeholders, partners and rights holders who play an important role in the sustainable use, management and conservation of the environment. The Project will ensure that

work and discussion spaces are available and created with project beneficiaries, which will be designed and implemented in harmony with their culture, times and organizational structures. Furthermore, it will include and pay special attention to women, the elderly and youth from indigenous and other local communities, in recognition of their role in maintaining, recovering and transferring traditional knowledge, and will support their inclusion and participation and that of other traditional experts in Project activities. This will be accompanied by informative materials, which may be prepared in native languages, if that is agreed.

Indigenous representatives who are officially delegated by their respective peoples will be encouraged to participate in the Project's decision-making spaces, such as the Technical Committee and the Regional Steering Committee - RSC, which is essential in order for their interests to be taken into account and for activities to be guided by their cultural realities.

Finally, to ensure that all stakeholders can express their doubts, questions and comments on the implementation of the Project, a mechanism will be established to respond to complaints or claims, as described below in chapter 5.

5. Mechanism for addressing complaints or claims

In order to address doubts, concerns and complaints that may arise during the preparation and implementation of the Project, a Complaints or Claims Redress Mechanism- MAQR will be established to facilitate civic engagement and participation by stakeholders. The MAQR will also link to WCS's and the World Bank's own Global Grievance Redress Mechanisms, and will be adjusted as needed throughout implementation. The purpose of the MAQR is to provide a mechanism for affected persons or communities, and others with knowledge of the circumstances, to submit complaints or claims in good faith about the Project's activities and impacts. It will ensure that complaints or claims are dealt with, answered, and documented in a fair and timely manner. It will also provide inputs to improve the implementation and results of the Project, and avoid conflicts by quickly responding to complaints and suggestions, in accordance with the following principles:

- Freedom of expression,
- Respect for the Cosmovision of Indigenous Peoples,
- Transparency and accessibility, to strengthen means of stakeholder participation and provide publicly accessible information on approaches addressed by the MAQR,
- Legitimacy, to provide security and strengthen governance,
- Equity, with emphasis on vulnerable groups with fewer opportunities, such as indigenous and Afro-descendant peoples, women, youth, and others.

5.1 What is a complaint or claim?

For the purposes of the MAQR, a complaint or claim is understood to be a grievance submitted in good faith about the Project and its activities, where there is reasonable cause to believe that it is contributing to or causing individuals or communities to suffer human rights abuses or rights violations¹⁸. It is important that these can be made anonymously, so non-public, sensitive and/or personally identifiable information is treated as confidential to the extent possible, depending on the circumstances. If filing a complaint or claim involves risks for the claimant, WCS will respond in

¹⁸ The term "human rights" refers to the rights contained in the Universal Declaration of Human Rights and described in WCS policies.

such a way that their privacy is protected and the confidentiality of the information is guaranteed, while allowing any confirmed grievance to be properly rectified. Under certain circumstances, WCS may be legally bound to disclose information provided under the MRA.

5.2 Who can file a complaint or claim?

The MAQR will be available to any interested party at any time during the project life cycle, as defined in chapter 3 of this document. The Project Coordinating Unit - PCU will be in charge of socializing the MAQR with stakeholders through joint work spaces from the beginning of Project implementation, paying special attention to indigenous and local communities and other vulnerable populations.

5.3 How is a complaint or claim filed?

To start the process, the following channels will be available and shared with stakeholders:

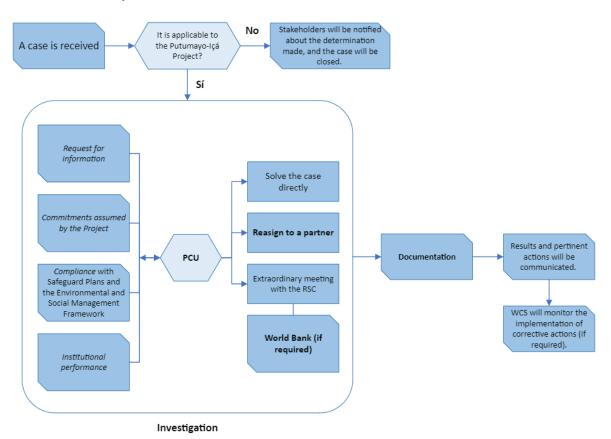
- (i) person-to-person reception through leaders and representatives of organizations and governance systems of Indigenous Peoples and local communities, which, in turn, will submit the case to the PCU, which will provide feedback in harmony with the culture and customs of indigenous and Afro-descendant peoples for resolving disagreements. It is important to note that leaders and representatives will be trained and involved in the operation of the MAQR,
- (ii) file a complaint or written claim by email and/or through the web pages of the Project or partner entities that will be designated before project activities begin. There will be a link on the Project website, called "Contact Us", which will provide a form so that any interested party can enter complaints or claims. Once entered, an automatic response will be generated to confirm receipt of the request, generate a filing number and communicate that a response will be provided within no more than 15 business days. This mechanism will also allow the person's identity to be protected, as it is not mandatory to fill out the name, identity card and address fields,
- (iii) by telephone, using lines enabled for this purpose, which will be defined before project activities begin.

For the respective investigation and in order to generate an appropriate personalized response, it is proposed that the following information be available:

- Name(s), affiliation(s), address(es) and other contact information of the complainant and/or their representative(s). Representatives should identify the person(s) on whose behalf the complaint or grievance is being filed, and provide evidence of their authority to represent that person(s). In any case, it is reiterated that whoever files a report can remain anonymous. However, it is important to note that anonymous reports could limit the ability of partner entities to adequately investigate and address the complaint or claim.
- A description of specific facts, circumstances and events that gave rise to the complaint or claim: location, date, time, names and descriptions of persons involved, statements made including exact quotes when possible, actions observed or witnessed, and names or descriptions of any witnesses. The more specific and detailed the information is, the more complete and effective the investigation and response will be.
- An explanation of harm suffered and how individual or community rights were violated. Whoever files a complaint or claim may refer to codes of conduct, standards, policies or other

frameworks that are relevant to the case and, where applicable, should describe any efforts to resolve the case through other available redress mechanisms.

• A description of the requested redress, where relevant or appropriate.



5.4 How are complaints or claims handled?



Once a case is received, it is referred to the PCU, which will develop a review plan that is appropriate for the location, nature, seriousness, and complexity of the complaint or claim. This plan will define the investigation process and response, including the following steps:

- Investigation: All complaints or claims will be classified into two broad categories: *"Applicable to the Putumayo-Içá Project"* or *"not applicable" to the Putumayo-Içá Project."* This classification is the responsibility of the PCU, headed by the Project Coordinator and the social and safeguards specialist. Cases classified as "Applicable" will be reclassified into the following categories, according to their nature:
 - *Request for information:* refers to statements that raise questions about responsibilities or dates of execution of activities,
 - *Commitments assumed by the Project*, refers to the application of protocols or plans for the implementation of Project activities, such as Workshops, Training Sessions, Technical Assistance, Intervention Activities, Monitoring and Follow-up.
 - *Compliance* of the Project with Safeguard Plans and the Environmental and Social Management Framework,

• *Institutional performance,* which includes all proposals received in relation to the performance of partner institutions of the Project.

Claims that are found to be false, frivolous or submitted with malicious intent will be classified as "not applicable," and will be rejected and excluded from any further consideration. Stakeholders will be notified about the determination made, and the case will be closed. The investigation may include interviews with Project personnel, witnesses, and affected individuals (to the extent possible and appropriate), review of relevant documentation and other materials, taking of photographs, as well as other information gathered to determine the factual basis of the case.

- ii. **Documentation:** all cases processed under the MAQR will be documented by the Safeguards specialist in WCS and tracked. Investigation results and any recommendations for resolution or corrective action will be documented in writing. If a complaint is received by one of the partner institutions, the head of the institution will be responsible to share the information with WCS. WCS will check periodically with the head of partner institutions for any update about complaints received.
- iii. **Communication:** the claimant will be notified that the complaint was received, and a contact will be identified. When the investigation is complete, the results and pertinent actions will be communicated through the means the claimant provided for receiving a response.
- iv. **Monitoring**: If recommended by the investigative report of the case, WCS will monitor the implementation of corrective actions taken and document progress.

The response time for any complaint filed may not exceed 15 business days. If there is a delay, stakeholders will be notified about the reasons for the delay and the deadline for response.

Depending on the nature of the case, the PCU will evaluate the viability of addressing and resolving it directly. If necessary, the PCU may rely on partners to complement the response to a complaint or claim, or will reassign it directly, and in that case, it will be the responsibility of the partner to continue the process and provide the respective response within the specified times, and keep the PCU informed. If warranted by the seriousness of the case, the PCU Coordinator may convene an extraordinary meeting of the RSC¹⁹, where all documentation required for decision-making will be submitted.

Communities and individuals that feel they were negatively affected by a project supported by the World Bank can also submit their complaints directly to the Bank through the Grievance Redress Service, using the following channels:

- By email: grievances@worldbank.org
- By fax: +1.202.614.7313
- By mail: World Bank, Grievance Redress Service, MSN MC10-1018, 1818 H Street Northwest, Washington, DC 20433, USA.

Finally, it is important to note that the PCU, in all cases, must document the entire process of a complaint or claim, submit the respective report to the RSC and summarize the information in semiannual reports to the World Bank.

¹⁹ As part of the institutional arrangements of the Project, the RSC will be in charge of its general supervision, and will comprise the operational focal points of GEF of each country or their delegates (SEMA in the case of Brazil) and WCS will act as the Secretariat of the Committee.

6. Implementation, follow-up and monitoring of the SEP

The implementation of the SEP will involve joint work with the focal points of each country and the corresponding partner institutions to ensure stakeholder participation. WCS will also have a social and safeguards specialist to support the implementation and monitoring of the proposed actions. Table 21 shows the responsibilities of the different actors regarding the implementation of the SEP.

Tuble 21. Responsibilities	of key partners/stakenolaers for the implementation of the SEP.
Actor/Stakeholder	Responsibilities
PCU (Project	- Planning, execution and follow-up and monitoring of the SEP.
Coordination Unit),	- Report to the RSC.
Specialist in	 Management and handling of the MAQR.
environmental and	- Coordination/supervision of contractor performance.
social standards	- Submission of reports to the World Bank.
	- Preparation of proposals for improving the implementation of the Project
	regarding stakeholder participation and relations.
WCS	- Follow-up on the stakeholder consultation and participation process.
	- Supervise compliance with SEP and MGAS guidelines and orientations.
	- Follow-up on the MAQR.
	 Monitoring and follow-up of cases resolved by the MAQR.
	- Contribute to the preparation and validation of reports to the RSC (WCS).
Focal points and	- Support SEP structuring and implementation.
project partners	- Management of MAQR responses, according to their jurisdiction.
Stakeholders	- Active participation in the Project.
	- Support the inclusive nature and proper implementation of the Project, and
	utilize MAQR and participation spaces defined in the SEP.

Table 21. Responsibilities of key partners/stakeholders for the implementation of the SEP.

Social and Safeguards Specialists will support monitoring of compliance with the SEP, including the MAQR. This team will submit reports to the RSC for semi-annual Committee meetings, or extraordinarily, at the request of one of its parties. It will submit reports to the World Bank as part of the semi-annual technical and financial progress reports. In both processes, the respective supporting documentation of the SEP's implementation will be attached (records of work sessions and training with stakeholders on the MAQR, documentation of cases processed through the MAQR, and others) and will suggest improvements to ensure effective stakeholder participation. The Project's results framework includes indicators that will also serve to monitor participation of affected parties and reports received and addressed through the MAQR. These indicators are included in Table 22:

Indicator name	Baseline	Goal	Source
Direct beneficiaries disaggregated by gender as a co- benefit of GEF investment (Number)	0	5,000	Project reports
Direct women beneficiaries as a co-benefit of GEF investment (%)	0	45	Project reports
Registered complaints on the delivery of Project benefits that were resolved (%)	0	100	MAQR

Table 22. Indicators associated with the implementation of the SEP.

7. Budget

Funding for the SEP implementation will be included as part of project cost under component 3. A budget has been prepared including the financial resources and personnel necessary for each of the activities to be implemented within the framework of the SEP.

Annexes

Country	Political Administrative Units
Brazil	Amazon state
DI dZII	Municipalities: Amaturá, Santo Antônio do Içá, São Paulo de Olivença.
	Municipalities: El Encanto, La Chorrera, Leticia, Puerto Alegría, Puerto Arica, Puerto Nariño,
Colombia	Puerto Santander, Tarapacá, Córdoba, Funes, Ipiales, Potosí, Puerres, Pasto, Colón, Mocoa,
Colonibia	Orito, Puerto Asís, Puerto Caicedo, Puerto Leguízamo, San Francisco, San Miguel, Santiago,
	Sibundoy, Valle del Guamuéz, Villagarzón.
	Parishes: El Dorado de Cascales, Santa Rosa de Sucumbios, Sevilla, Cuyabeno, Puerto Libre,
Ecuador	Dureno, General Farfan, Jambeli, Nueva Loja, Pacayacu, Santa Cecilia, Palma Roja, Puerto
	Bolívar, Puerto el Carmen del Putumayo, Puerto Rodríguez, Santa Elena, Rosa Florida.
Peru	Districts: Putumayo, Rosa Panduro, Teniente Manuel Clavero, Yaguas.

Annex 1. List of Political and Administrative Units involved in the project

Annex 2. Legal framework of Brazil, Colombia, Ecuador and Peru, regarding participation, access to information and free, informed consultation with Indigenous Peoples.

	Theme of the standards							
Country	Participation and access to information	Free, informed consultation with Indigenous Peoples						
	 Ley de Acceso a la Información 	- Political Constitution, chapter "the Indigenous" and						
	Ambiental [Law on Access to	article 68 of the Acto de las Disposiciones Constitucionales						
Brazil	Environmental Information] (Law	Transitorias [Act of Transitory Constitutional Provisions]						
DI dZII	No. 10650/2003)	- Legislative Decree ratifying Convention 169 (Decree No.						
	- Water Law (Federal Law No.	143/2002).						
	9433/1997)	- Regional consultation protocols						
		- Political Constitution, articles 1, 7, 63, 287, 329 and 330.						
	 Ley de Veedurías Ciudadanas 	- Law approving Convention 169 (Law 21/1991)						
	[Citizen Oversight Law] (Law No.	- Decree No. 1397/1996.						
	850/2003)	- Presidential Directive No. 001/2010, establishing actions						
	 Ley de Transparencia y del 	that require consultation, those that do not, and						
	Derecho al Acceso a la Información	mechanisms to carry it out.						
Colombia	[Law of Transparency and the	 Decree 2893/2011 creating the Department of Prior 						
	Right of Access to Information]	Consultation of the Ministry of the Interior.						
	(Law No. 1712/2014)	- Decree 2613/2013 and Presidential Directive 10/2013						
	 Ley Estatutaria de Participación 	that indirectly regulate prior consultation.						
	[Statutory Law of Participation]	- Protocols for relations with Indigenous Peoples and Afro-						
	(Law No. 1757/2015)	descendant communities.						
		- Decision of the Constitutional Court T-063/19						
		- Political Constitution of Ecuador, articles 56, 57 and 398,						
	 Ley Orgánica de Participación 	expressly recognizing the right to consultation.						
	Ciudadana [Organic Law of Citizen	- Resolution No. 304/1998 ratifying Convention 169.						
Ecuador	Participation] (2010)	- Decree 1247/2012, regulations for the implementation of						
LCuauoi	 Organic Law of Transparency and 	free, prior and informed consultation for bidding and						
	Access to Public Information (Law	allocating hydrocarbon areas and blocks.						
	No. 24/2004)	- Criteria established by the Constitutional Court (March						
		2010), on prior consultation						

	Theme of the standards							
Country	Participation and access to information	Free, informed consultation with Indigenous Peoples						
Peru	 Law No. 26300/1994 on the Derechos de Participación y Control Ciudadanos [Rights of Citizen Participation and Control]. Ley de Transparencia y Acceso a la Información Pública [Law on Transparency and Access to Public Information] (No. 27806/2002) Ley Marco del Sistema Nacional de Gestión Ambiental [Framework Law of the National Environmental Management System] (Law No. 28245/2005). Ley Orgánica de Gobiernos Regionales [Organic Law of Regional Governments] (Law No. 27867/2003 and Law No. 28056/2003). 	 Political Constitution, articles 2, 19, 88, 89, 149 and 191, on the rights of Indigenous Peoples. Legislative Resolution No. 26253/1993 approving Convention 169. Ley del derecho a la consulta previa a los pueblos indígenas u originarios [Law on the right to prior consultation with indigenous or native peoples] (No. 29785/2011) Regulations of the Law on the Right to Prior Consultation of Indigenous or Native Peoples (Legislative Decree No. 001-2012-MC/2012) 						

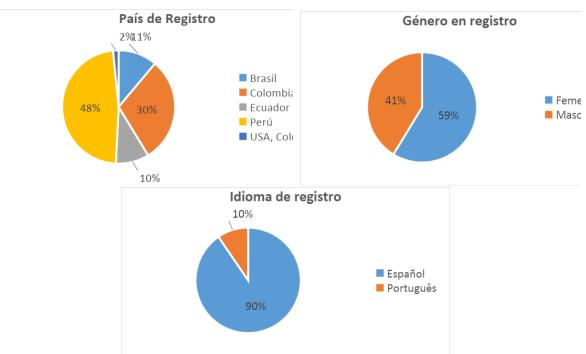
Annex 3. Webinar Report.

- **Date**: February 4, 2021
- **Organized by**: Ministerio de Ambiente y Desarrollo Sostenible de Colombia, Ministerio de Ambiente, Agua y Transición Ecológica de Ecuador, Ministerio del Ambiente de Perú, Secretaría de Medio Ambiente del Estado de Amazonas, y Wildlife Conservation Society junto con PID Amazonía. Facilitator: Charo Lanao.
- Objectives:
 - o Socialize background, objectives, benefits and opportunities of the project
 - Receive feedback on the information provided, as well as concerns, suggestions and contributions.
 - Share the project website and channels to receive questions and comments.
- Agenda:
 - Project presentation
 - Panel presentations by: Padu Franco (Regional Director AAO, WCS), Catalina Gutierrez (Director of the Colombia Program, WCS), Edwin Agudelo (SINCHI, Colombia), Dallas González (MINAM, Peru), Luis Borbor (MAATE, Ecuador) and George Rebelo (Brazil).
 - o Questions
 - o Closing
- <u>Webinar</u> en Facebook Live y zoom
- Mechanisms for collecting questions, comments and suggestions:
 - o <u>Form</u>
 - Webpage: <u>Cuenca Putumayo-Içá</u>
 - Email: <u>contacto@cuencaputumayoica.com</u>

Results:

- Total attendees (Zoom + Facebook Live) = 153.
- Zoom: Total attendees (more than 30 minutes of connection) = 101, Total connections= 151, Average connection duration (of total attendees)= 58.3 minutes.
- Facebook live: 52 viewers, 251 interactios, 1.582 people reached.

According to the attendance records of the Google format distributed in the call, the following results could be found:



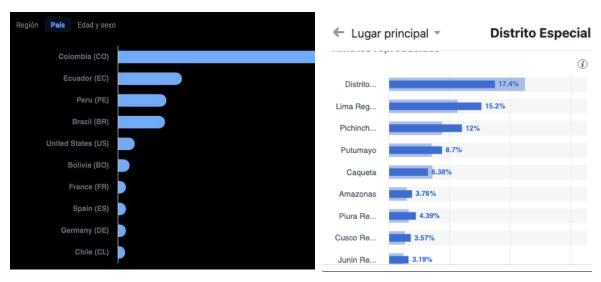
• Total attendes: 63

• Registered institutions

Amazon Conservation Team ANA Anecap Asociación de Autoridades Tradicionales Mesa Permanente de trabajo por el Pueblo Cofán Aunap CAM CORPOAMAZONIA CSM E P FECONAFROPU - PERU ESTRECHO PUTUMAYO. Field Museum Fiscalía Especializada en Materia Ambiental (FEMA) FONAKISE (de la nacionalidad Kichwa de Sucumbíos) Independiente Instituto del Bien Común

Instituto Geofísico del Perú MINAM Ministerio de Ambiente y Agua Ministerio de Ambiente y Desarrollo Sostenible Ministerio del Ambiente Ministerio del Ambiente (OEFA) - Perú Museo de Historia Natural Natura & Co natura cosméticos **OCIBPRY BAJO PUTUMAYO - YAGUAS** OEFA Organización de la Nacionalidad Indígena Siona del Ecuador Parque Nacional Natural La Paya Parques Nacionales Naturales de Colombia PEBDICP-MIDAGRI Proyecto Especial Binacional Desarrollo Integral de la Cuenca del Río Putumayo PEDICP PNN - Dirección Territorial Amazonia Programa Nacional de Conservación de Bosques para la Mitigación del Cambio Climático. Promotores ambientales comunitarios PACOA Secretaria de Estado do Meio Ambiente - SEMA/AM Secretaria Executiva de Ciência, Tecnologia e Inovação SERNANP Sociedad Zoologica de Francfort UEA UNALM UNIVERSIDADE DO ESTADO DO AMAZONAS Universidade Federal de Juiz de Fora World Wildlife Fund, Inc. - Peru

Facebook Live results





Reproducciones de video totales de 3 segundos en Facebook: 1 mil 🕧



Webinar attendance list:

Name	Last name	Gend er	Count ry	Institution	Position	Email
Rosari o	Gómez	Feme nino	Colo mbia	WCS	Consultora	rogomezs78@gmail.com
Maria na Pereir a de Almeid a	Cohen	Femin ino	Brasil	Secretaria Executiva de Ciência, Tecnologia e Inovação	Assessora	mcohen@sedecti.am.gov.br
Guiller mo	Estupiñ an	Mascu lino	Brasil	WCS	Especialista Recursos pesqueros	gestupinan@wcs.org
Mario Paolo	Menen dez	Mascu lino	Perú	Ministerio del Ambiente	Especialista	mmenendez@minam.gob.pe
Cynthi a Jullian a	Vergara y Garcia	Feme nino	Perú	SERNANP	Especialista en Manejo de Recursos	cvergarayg@sernanp.gob.pe
Xiomar a	Forero	Feme nino	Colo mbia	Parques nacionales naturales de Colombia	Bióloga	xiomarajuleidy86@gmail.com
Valenti na	Cardon a	Feme nino	Colo mbia	Amazon Conservatio n Team	Ecóloga proceso Pueblos Indígenas en Aislamiento y Contacto Inicial	vcardona@actcolombia.org

Javier	Cuellar	Mascu lino	Colo mbia	Amazon Conservatio n Team	Profesional de campo	ejavic@hotmail.com
Alejan dra Graciel a	Martíne z Grimald o de Takahas hi	Feme nino	Perú	Instituto Geofísico del Perú	Investigado ra científica asociada	amartinez@igp.gob.pe
Emilia	Trueba	Feme nino	Ecuad or	Independie nte	Médico Veterinario	emiliatruebar@gmail.com
Carolin a	Escobar Victoria	Feme nino	Colo mbia	Banco Mundial	Consultora social	cescobarvictoria@worldbank.org
Aderly Andrés	Yap Arévalo	Mascu lino	Perú	Fiscalía Especializa da en Materia Ambiental (FEMA)	Responsabl e de la Unidad de Monitoreo Satelital	aderly.yap@pucp.pe
Carlos Fernan do	León Quinter O	Mascu lino	Colo mbia	Parques Nacionales Naturales de Colombia	Orientador gestión fronteriza - Dirección Territorial Amazonia	gestionfronteras.dtam@parquesnac ionales.gov.co
María Eugeni a	Arroyo Osso	Feme nino	Perú	World Wildlife Fund, Inc Peru	Coordinado ra de Monitoreo y Evaluación	me.arroyo@wwfperu.org
Carlos	Sornoza Moran	Mascu lino	Ecuad or	CSM E P	Tecnico	forestal.usuarios.2018@gmail.com
Carolin a	Rojas	Feme nino	Colo mbia	Banco Mundial	Especialista Ambiental	crojasorjuela@worldbank.org
JEFFER SON	RODRIG UES DE QUADR OS	Mascu lino	Brasil	UNIVERSID ADE DO ESTADO DO AMAZONAS	PROFESSOR	quadros.jefferson@gmail.com
Ana Rosa	Sáenz Rodrígu ez	Feme nino	Perú	Instituto del Bien Común	Coordinado ra regional Loreto	anarositasaenz@gmail.com
Mayra	Romero	Feme nino	Ecuad or	WCS Ecuador	Especialista de Comunicaci ón	mromero@wcs.org
Adrian a del Pilar	Reina Quinter o	Feme nino	Colo mbia	Banco Mundial	Consultora Ambiental	areinaquintero@worldbank.org
juan camilo	padilla	Mascu lino	Colo mbia	natura cosméticos	líder proyecto Amazonía	juanpadilla@natura.net

					viva región andina	
Fátima	García Figuero a	Feme nino	Perú	WCS	consultora	fgfigueroa@gmail.com
Marin a	Quinter o Meagua je	Feme nino	Colo mbia	Asociación de Autoridade s Tradicional es Mesa Permanent e de trabajo por el Pueblo Cofán	Secretaria ejecutiva	marinaquintero11@gmail.com
Claudi a Astrid	Núñez Prieto	Feme nino	Colo mbia	Parques Nacionales Naturales de Colombia- MINAMBIE NTE	Profesional Especializad o 2028-16 Asuntos Internacion ales y Cooperació n	claudia.nunez@parquesnacionales. gov.co
Tatian a Zarella	Pequeñ o Saco	Feme nino	Perú	MINAM	Directora de Monitoreo y Evaluación de los Recursos Naturales d el Territorio	tpequeno@minam.gob.pe
Jenny Lorena	Ortiz Ramírez	Feme nino	Colo mbia	Aunap	Profesional contratista	jennylorena@gmail.com
Marice la	Granda	Feme nino	Ecuad or	Organizació n de la Nacionalida d Indígena Siona del Ecuador	Técnico Especialista de Ambiente y Territorio	marigranda93@gmail.com
Fátima	García Figuero a	Feme nino	Perú	WCS	consultora	fgfigueroa@gmail.com
Daniel	Sumala via	Mascu lino	Perú	Banco Mundial	Consultor	dsumalaviacasuso@worldbank.org
Renata	Silva Cunha	Femin ino	Brasil	Natura & Co	Coordinado ra de Suministros de las Cadenas de la	renatacunha@natura.net

					Sociobiodiv ersidad	
Nades da	Cortez Farfan	Feme nino	Perú	SERVICIO NACIONAL DE ÁREAS NATUARAL ES PROTEGIDA S POR EL ESTADO - PERU	Especialista de la Unidad Operativa Funcional de Gestión Participativ a	nadesda31cortez@gmail.com
Ayub	Borges	Mascu lino	Brasil	Secretaria de Estado do Meio Ambiente - SEMA/AM	Assessor Técnico	amarques@sema.am.gov.br
Leydi Marcel a	Carvajal Álvarez	Feme nino	Colo mbia	Promotores ambientale s comunitari os PACOA	Coordinado r	promotoresambientalescomunitari os@gmail.com
Cesar Gregor io	Espiritu Limay	Mascu lino	Perú	UNALM	Estudiante de maestría	unicesar.espiritu.limay@gmail.com
Lucian a Robert a Sarme nto	silva	Feme nino	Brasil	ANA Brasil	Especialista en Recursos Hidricos	luciana.sarmento@ana.gov.br
Farah	Carrasc o Rueda	Feme nino	Perú	Field Museum	Coordinado ra Corredor Biocultural del Putumayo	fcarrasco@fieldmuseum.org
Robert o	Chavez	Mascu lino	Perú	Ministerio del Ambiente	Especialista en Gestión de la Informació n	rchavezm@minam.gob.pe
Claus	Garcia	Mascu lino	Perú	Sociedad Zoologica de Francfort Perú	Coordinado r	claus.garcia@fzs.org
SOCOR RO DEL PILAR	VIVANC O LÓPEZ	Feme nino	Perú	INSTITUTO GEOFÍSICO DEL PERÚ	ESPECIALIS TA DE INVESTIGAC IÓN	svivanco@igp.gob.pe
Frida Ximen a	Camarin o	Feme nino	Perú	ninguno	estudiante	xcamarinomenendez@gmail.com

	Menén dez					
José Luis	Naula	Mascu lino	Ecuad or	Ministerio del Ambiente y Agua del Ecuador - Punto Focal Operativo GEF	Coordinado r de Cooperació n Internacion al	jose.naula@ambiente.gob.ec
Andre a	Borbor	Feme nino	Ecuad or	Ninguna	Estudiante	sandrineborbor@gmail.com
Jorge Henriq ue	Da Silva Melguei ro	Mascu lino	Brasil	UEA	Mestre em Gestão e Regulação em Recursos Hídricos	jorgehenriquemelgueiro@gmail.co m
Tatian a	Losada	Feme nino	Colo mbia	PNN - Dirección Territorial Amazonia	Profesional de gestión del conocimien to	gestionconocimiento.dtam@parque snacionales.gov.co
Erland Juliatt	Terrone s Ahuite	Mascu lino	Perú	Programa Nacional de Conservaci ón de Bosques para la Mitigación del Cambio Climático.	Jefe del Área Zonal Loreto	eterrones@bosques.gob.pe
Ana Lucia	Bermúd ez Romero	Feme nino	Colo mbia	Sociedad Zoológica de Frankfurt	Líder Recurso Hidrobiolog ico	analucia.bermudez@fzs.org
Pablo	Soria Ruiz	Mascu lino	Perú	PEBDICP- MIDAGRI Proyecto Especial Binacional Desarrollo Integral de Ia Cuenca del Río Putumayo	Director Ejecutivo	psoriar@gmail.com
Argeni s	Lasso	Feme nino	Colo mbia	CORPOAM AZONIA	Directora Territorial Putumayo	argenislasso@corpoamazonia.gov.c 0
Marth a	Barragá n Acosta	Feme nino	Colo mbia	Ministerio de Ambiente y	Profesional Especializad a- DGIRH	mcbarragan@minambiente.gov.co

Cristin				Desarrollo		
a				Sostenible		
Mario	Coquinc he Sanda	Mascu lino	Perú	FECONAFR OPU - PERU ESTRECHO PUTUMAY O.	TESORERO	mairidica75@gmail.com
Catalin a	Espinos a	Feme nino	Colo mbia	WCS	Regional Business Manager	cespinosa@wcs.org
Angel	Onofa	Mascu lino	Ecuad or	Ministerio de Ambiente y Agua	Especialista en Biosegurida d	segundo.onofa@ambiente.gob.ec
Antoni o	Ramírez Velásqu ez	Mascu lino	Perú	Ministerio del Ambiente (OEFA) - Perú	Responsabl e de Planeamien to	aramirezv@oefa.gob.pe
Eliana	Martine z	Feme nino	Colo mbia	Parques Nacionales Naturales de Colombia	jefe de área protegida	eliana.martinez@parquesnacionale s.gov.co
Osiris	Peralta Ardila	Feme nino	Colo mbia	CAM	Profesional especializad o	operalta@cam.gov.co
ANIBA L HONO RIO	DAHUA ANDI	Mascu lino	Ecuad or	FONAKISE (de la nacionalida d Kichwa de Sucumbíos)	Presidente de la Federación de Organizacio nes de la Nacionalida d Kichwa de Sucumbíos- Ecuador (FONAKISE)	honorioandi@gmail.com
Sol Yadira	Torres	Feme nino	Colo mbia	CORPOAM AZONIA	Contratista	solyadira2004@gmail.com
MILLE	NARVAE Z SANTAN A	Mascu lino	Perú	OCIBPRY BAJO PUTUMAY O - YAGUAS	PRESIDENT E	millernarvaes1966@gmail.com
Marco s A.	Ríos Paredes	Mascu lino	Perú	Universidad e Federal de Juiz de Fora	Estudiante de Maestría	marcosriosp@gmail.com
VIVIAN A	RAMOS	Feme nino	Perú	SERNANP	ESPECIALIS TA EN ARTICUALCI ON	vramos@sernanp.gob.pe

					TERRITORIA	
GABRI EL	TORRES FLORES	Mascu lino	Perú	FECONAFR OPU -	L SECRETARI O	putumayomairidicai@gmail.com
SILVIA SOLED AD	VALENZ UELA REYNA	Feme nino	Perú	Museo de Historia Natural	Investigado ra asociada	silviavalenzuelar@gmail.com
Galo	Zapata Ríos	Mascu lino	Ecuad or	Wildlife Conservatio n Society - Ecuador	Director científico	gzapata@wcs.org
Johann a	Garay	Feme nino	Perú	Ministerio del Ambiente	Directora	jgaray@minam.gob.pe
JUAN CARLO S	ACEVED O MANUE LO	Mascu lino	Perú	OEFA	ESPECIALIS TA EN PLANEAMIE NTO	OPP38@OEFA.GOB.COM
Alejan dra	Calderó n Merchá n	Feme nino	Colo mbia	Amazon Conservatio n Team	Profesional Social	acalderon@actcolombia.org
Ana Maria	Gonzale z Velosa	Feme nino	USA	Banco Mundial	Especialista ambiental senior	vgonzalez3@worldbank.org
Vaness a	García	Feme nino	Colo mbia	WCS	Program Officer	vgarcia@wcs.org
Mario Alexan der	Madrid Ordoñe z	Mascu lino	Colo mbia	Parque Nacional Natural La Paya	Jefe de AP	alexander.madrid@gmail.com
Fermin	CHIMAT ANI	Mascu lino	Perú	Anecap	Presidente	fchimatani@anecapperu.org
maria elena	urriste	Feme nino	Argen tina	Wildlife Conservatio n Society	Associate General Counsel	murriste@wcs.org
Teofilo	Torres Tuesta	Mascu lino	Perú	SERNANP	Jefe del Parque Nacional Yaguas	ttorres@sernanp.gob.pe
Diana	Alvira	Feme nino	USA, Colo mbia	Field Museum	Coordinado ra Programa Conservaci ón para el el Bienestar en la Amazonia Andina	dalvira@fieldmuseum.org
Sandra Bivian a	Cardon a Ospina	Feme nino	Colo mbia	Parque Nacional	Profesional Universitari o	estrategiasespeciales.lapaya@parq uesnacionales.gov.co

				Natural La Paya			
Elisa	ARMIJO S	Feme nino	Perú	Instituto Geofísico del Perú	Investigado ra científica	earmijos@gmail.com	
Javier	Shuping ahua Tangoa	Mascu lino	Perú	PEDICP	Especialista en Formulació n de Proyectos	jstamazonico@gmail.com	
Elena	Castro	Feme nino	Perú	Ministerio del Ambiente	Coordinado ra de la Gestión Integrada de los Recursos Naturales	ecastros@minam.gob.pe	
JOSILE NE	MONTEI RO JEFFRES	Femin ino	Brasil	Secretaria de Estado de Meio Ambiente	Supervisora	josi.bio16@gmail.com	

Country	Organizations	Metodology	Expected result	Expected report date
		1. Based on previous communications with OZIP leaders, the communities associated with OZIP will be prioritized. These communities will participate in the Project.	 Report on communities prioritized to participate in the Project. 	1. November 2022
	OZIP	2. Following this, through OZIP, the authorities of the prioritized communities will be contacted in order to develop a roadmap of the work that can be developed together. If it is not possible to meet in person, virtual meetings will be sought.	2. Face-to-face socialization and development of a roadmap with the prioritized communities.	2. March 2023
Colombia	Mesa Permanente del Pueblo Kofán	 A face-to-face meeting will be held in La Hormiga, Putumayo. In this meeting the project will be presented and it will be understood which communities are interested in which actions of the project. If it is not possible to meet in person, virtual meetings will be sought. Following this, spaces will be created with authorities from each prioritized community and a corresponding road map will be developed. 	 Report of the meeting Mesa Pueblo Cofán Report and roadmap with prioritized communities. 	 September 2022 March 2023
	Asociación COINPA Puerto Alegría	 Given that COINPA is located in a remote area with difficult access due to public security issues, a meeting will be held with them by telephone. It will be suggested that some of their leaders travel to Puerto Leguízamo or Puerto Asís, in the department of Putumayo. After the face-to-face meeting can be held, the communities associated with COINPA that could participate in the project will be prioritized. Finally, we will seek to contact the indigenous authorities of the prioritized communities and facilitate their travel to Puerto Leguízamo, Puerto Asís or a nearby town, in order to develop a roadmap for joint work. 	 Report and results of virtual meeting Prioritization of interested communities and in areas of interest of the project. Report and roadmap with prioritized communities. 	 September 2022 December 2022 March 2023

Annex 4. Schedule of socialization events

CIMPUM - Consejo indígena pueblo Muruy	 Given that CIMPUM is located in a remote area with difficult access due to public security issues, we will seek to have a meeting with them by telephone. It will be suggested that some of their leaders travel to Puerto Leguízamo or Puerto Asís, in the department of Putumayo. After the face-to-face meeting, the communities associated with CIMPUM that could participate in the project will be prioritized. Finally, we will seek to contact the indigenous authorities of the prioritized communities and facilitate their travel to Puerto Leguízamo, Puerto Asís or a nearby town, in order to develop a roadmap for joint work. 	 Report and results of virtual meeting Prioritization of interested communities and in areas of interest of the project. Report and roadmap with prioritized communities. 	 September 2022 December 2022 March 2023
AIZA - Asociación indígena Zona Arica	 AIZA leaders will be invited for face- to-face socializations in El Estrecho, Peru, however this may not be possible, due to the remoteness of their location. In such case, virtual meetings will be held. After the meeting (virtual or face- to-face), the communities associated with AIZA that could participate in the project will be prioritized. Finally, we will seek to contact the indigenous authorities of the prioritized communities and facilitate their travel to Puerto Leguízamo, Puerto Asís or a nearby town, in order to develop a roadmap for joint work. 	 Report and results of first face-to- face/virtual meeting. Prioritization of interested communities and in areas of interest of the project. Report and roadmap with prioritized communities. 	 December 2022 March 2023 May 2023
CIMTAR Tarapacá	 Face-to-face meetings will be proposed in Taparacá with CIMTAR and other stakeholders that are near or can travel to this area. If face-to- face meetings are not possible, virtual meetings will be proposed. Priority will be given to communities under CIMTAR that are interested in participating in the project and with which Project activities can be implemented. The indigenous authorities of the prioritized communities will be 	 Report and results of first face-to- face/virtual meeting. Prioritization of interested communities and in areas of interest of the project. Report and roadmap with 	 October 2022 December 2022 March 2023

		contacted and their travel to Leticia will be facilitated in order to develop a roadmap for joint work.	prioritized communities.	
	ASOAINTAM	 Face-to-face meetings will be proposed in Taparacá with ASOAINTAM and other stakeholders that are near or can travel to this area. If face-to-face meetings are not possible, virtual meetings will be proposed. Priority will be given to the communities under ASOAINTAM that are interested in participating in the project and with which Project activities can be implemented. The indigenous authorities of the prioritized communities will be contacted and their travel to Leticia will be facilitated in order to develop a 	 Report and results of first face-to- face/virtual meeting. Prioritization of interested communities and in areas of interest of the project. Report and roadmap with prioritized communities. 	 October 2022 December 2022 March 2023
Brazil	ACIK	 roadmap for joint work. 1. ACIK and AMIT will be invited to participate in virtual meetings to present the project. At this meeting, a proposal will be made to hold face-to-face meetings. Depending on the response of the associations, we will try to organize face-to-face meetings in towns near Tabatinga. If this is not possible, we will try to mobilize leaders of these organizations in areas close to Tabatinga. 2. Priority will be given to communities interested in the project and located in the areas prioritized by the project. 3. The indigenous authorities of the prioritized communities will be contacted and their travel to Tabatinga will be facilitated in order to develop a roadmap for joint work. 	 Report and results of first face-to- face/virtual meeting. Prioritization of interested communities and in areas of interest of the project. Report and roadmap with prioritized communities. 	 Dicember 2022 March 2023 May 2023

ACISP	-	 Priority will be given to working with the communities associated with ACISPO that are located in the Putumayo-Icá watershed. Following this, these communities will be contacted virtually and a face-to-face meeting will be proposed. Face-to-face meetings will be held with the communities, to develop a roadmap for joint work 	 Report and results of first face-to- face/virtual meeting. Prioritization of interested communities and in areas of interest of the project. Report and roadmap with prioritized communities. 	 December 2022 March 2023 May 2023
Içá Assoc Pesca Santo do Içá Asoci Ios W Amaz (AWA Colôn pesca	ación de (itotos del onas (S) ia de idores de Antônio	1. In 2021, the Project was presented to these organizations. The communities associated with these organizations will be prioritized in order to be able conduct a face-to- face meeting in Santo Antonio de Icá, to develop a roadmap for joint work.	1. Report with results of the socialization and roadmap with the prioritized communities.	1. March 2023
COIAE FEPES Funda Nacio Indíge (FUN/ OKAS Org. Kokar Amaz	3 SCA ación Inal ena Al) Indígena ma do onas	 Virtual meetings will be held with those organizations that have internet access and agree to participate in this meeting. With those organizations that do not have internet access, face- to-face meetings will be held to present the project and prioritize the communities interested in the project. Virtual meetings will be held with those community authorities that are associated under these organizations. For those authorities that are not able to have a virtual meeting, a face-to- face meeting will be held, depending on their location. Once the meetings with prioritized community authorities are held, a roadmap for project implementation will be developed. 	 Report and results of first face-to- face/virtual meeting. Prioritization of interested communities and in areas of interest of the project. Report and roadmap with prioritized communities. 	 December 2022 March 2023 May 2023

	ONISE FONAKISE Nacionalidad Secoya Nacionalidad Siona Nacionalidad Siekopai	 Leaders of the indigenous organizations from Putumato, Ecuador will be invited for a meeting in Sucumbíos, Ecuador. At this meeting the project will be presented and the associations will be asked to collaborate in prioritizing communities that may be interested to participate in the Project. Virtual and/or face-to-face meetings will be held with the authorities of those communities prioritized. During these meetings, a roadmap will be developed with each community, in accordance with their work plan. 	 Report and results of first face-to- face/virtual meeting. Prioritization of interested communities and in areas of interest of the project. Report and roadmap with prioritized communities. 	 July 2022 December 2022 March 2023
Peru	AIDESEP	 A meeting will be convened in Lima, where some AIDESEP leaders are located, in which the project will be presented and the communities interested in working on the actions/geographies prioritized in the project will be prioritized. Virtual meetings will be held with those community authorities that are associated under AIDESEP. For those authorities that are not able to hold a virtual meeting, a face-to-face meeting will be held, depending on their location. Once the meetings with prioritized community authorities are held, a roadmap for project implementation will be developed. 	 Report and results of first face-to- face/virtual meeting. Prioritization of interested communities and in areas of interest 	1. July 2022 2. December 2022
	ANECAP	 1. A meeting will be convened in Lima, where some ANECAP leaders are located, in which the project will be presented and the communities interested in working on the actions/geographies prioritized in the project will be prioritized. Virtual meetings will be held with those community authorities that are associated under ANECAP. For those authorities that are not able to hold a virtual meeting, a face-to-face meeting will be held, depending on their location. 	of the project. 3. Report and roadmap with prioritized communities	3. March 2023

	3. Once the meetings with prioritized community authorities are held, a roadmap for project implementation will be developed.		
ECA SIECO PAI	1. A meeting will be convened at the Peru-Ecuador border, where some ECA leaders are located, to present the project and prioritize the communities interested in working on the actions (geographics prioritized in	1. Report and results of first face-to- face/virtual	
ECA ÑUKANCHIPA SUMAK SACHA	 the actions/geographies prioritized in the project. 2. Face-to-face meetings will be held with those community authorities that are associated under ECA. For those authorities that are not able to have a face-to-face meeting, the meeting will be held virtually. 3. Once the meetings with prioritized community authorities are held, a roadmap for project implementation will be developed. 	 meeting. 2. Prioritization of interested communities and in areas of interest of the project. 3. Report and roadmap with prioritized communities. 	 February 2023 March 2023 May 2023
FECOIBAP	With the support of the Field Museum and FECOIBAP, Project activities of interest to communities will be prioritized. Base don this, indigenous authorities will be contacted to socialize prioritized activities	 Field Museum visit report, indicating which project actions are aligned with the life plans of the participating communities. Report and roadmap with the communities interested in working on the project. 	1. June 2022 2. January 2023
FECONAFROPU	A virtual meeting will be held with FECONAFROPU through Pact, an organization that is working with this association in the framework of a project financed by USAID. This meeting will seek to understand if there are particular interests within FECONAFROPU to work on the	 Virtual meeting report with Pact Report and roadmap if applicable with the communities 	1. June 2022 2. February 2023

		Putumayo-Icá GEF project. After this virtual meetings with the corresponding indigenous authorities will be organized.	interested in the project.	
FECO	NAMAI	1. Conduct face-to-face meetings in the urban centers closest to the sites where the leaders of these	1. Report and results of first	
FEKIN	ИМЕР	associations are located. If this is not face-to- possible, virtual meetings will be face/virtual organized. meeting.	face/virtual meeting.	1. July 2022
FIKAF	PIR	 Face-to-face meetings will be held with those community authorities that are associated with these organizations. With those authorities that cannot be met in person, the meeting will be held virtually. Once the meetings with the prioritized community authorities, a roadmap for the implementation of the project will be developed. 	 Prioritization of interested communities and in areas of interest of the project. Report and roadmap with prioritized communities. 	 December 2022 March 2023
OCIB	PRY	 A meeting will be convened in El Estrecho, Peru, where some OCIBPRY leaders are located, in which the project will be presented and the communities interested in working on the actions/geographies prioritized in the project will be prioritized. Face-to-face meetings will be held with those community authorities that are associated under OCIBPRY. For those authorities that are not able to have a face-to-face meeting, the meeting will be held virtually. Once the meetings with prioritized community authorities are held, a roadmap for project implementation will be developed. 	 Report and results of first face-to- face/virtual meeting. Prioritization of interested communities and in areas of interest of the project. Report and roadmap with prioritized communities 	 July 2022 December 2022 March 2023

		1	ı
OISPE	 1. A meeting will be convened at the Peru-Ecuador border, where some OISPE leaders are located, in which the project will be presented and the communities interested in working on the actions/geographies prioritized in the project will be prioritized. Face-to-face meetings will be held with those community authorities that are associated under OISPE. For those authorities that are not able to hold a face-to-face meeting, the meeting will be held virtually. 	 Report and results of first face-to- face/virtual meeting. Prioritization of interested communities and in areas of interest of the project. Report and 	 July 2022 December 2022 March 2023
	3. Once the meetings with prioritized community authorities are held, a roadmap for project implementation will be developed.	roadmap with prioritized communities	
ONAMIAP	 A meeting will be convened in Lima, where some ONAMIAP leaders are located, in which the project will be presented and the communities interested in working on the actions/geographies prioritized in the project will be prioritized. Virtual meetings will be held with those community authorities that are associated with ONAMIAP. For those authorities that are not able to hold a virtual meeting, a face-to-face meeting will be held, depending on their location. Once the meetings with prioritized community authorities are held, a roadmap for project implementation will be developed. 	 Report and results of first face-to- face/virtual meeting. Prioritization of interested communities and in areas of interest of the project. Report and roadmap with prioritized communities 	 June 2022 December 2022 March 2023
ORPIO	 A meeting will be convened in Iquitos, ORPIO's headquarters, in which the project will be presented and the communities interested in working on the actions/geographies prioritized in the project will be prioritized. Face-to-face meetings will be held in Iquitos with those community authorities that are associated under ORPIO and are in the area. With those authorities that are not able to have a face-to-face meeting, the meeting will 	Report and results of first face-to- face/virtual meeting. 2. Prioritization of interested communities and in areas of interest of the project. 3. Report and roadmap with	 June 2022 December 2022 March 2023

	be l	neld	virtually.	prioritized communities	
	3. Once the m community a roadmap for the project wil	uthorities are the implemen	held, a tation of		